

MEMORANDUM

Date: 2-1-25

To: Honorable Board of County Commissioners

Planning and Zoning Board

From: Jie Shao, AICP, MCP, Planner, Principal

Subject: A Large Scale Plan Amendment (Text Amendment) to amend Future Land Use (FLU)

Appendix VII: Compact Growth Mixed Use Master Development Plan, Petition Number

TCP-24-03

Request:

A privately initiated request to amend Future Land Use (FLU) Appendix VII: Compact Growth Mixed Use Master Development Plan by:

- 1) Changing the name of Section 1 from "West County Town Center" to "Harbor Village".
- 2) Amending the total acreage of this project from 1,187± to 1,174.14± acres.
- 3) Amending
 - a) 1.A: Base Residential Density to decrease the base density from 1,831 units to 1,790 units.
 - b) 1.B: Maximum Residential Density to reduce the residential development rights from 3,960 units to 3,475 units.
 - c) 1.C: to rename and amend "Maximum Floor Area Ratio" to "Maximum Commercial and Light Industrial Intensity".
 - d) 1.D: to remove "Perpetual Conservation Easement" and replace with "Uses Permitted Within Area A As Shown on Figure 1-C".
 - e) 1.E: Master Development Plan to adopt a new Master Land Use Plan/Pattern Book.

Applicant:

Maronda Homes LLC, of Florida 4005 Maronda Way Sanford, FL 32771

Agents:

Attorney Robert H. Berntsson & Alexis Crespo, AICP 3195 S. Access Road Englewood, FL 34224

Analysis:

The subject property is generally located southeast of McCall Road (SR 776) and southwest of the Myakka River, in the West County area and within Commission District IV. The site contains approximately 1,174.14 acres.



TCP-24-03, PAL-24-04 and PD-24-14 Area Image

History of the "West County Town Center" Project and Reason for this Text Amendment:

In May 2008, the property owner/applicant, Dennis J. Fullenkamp, who owned the entire subject property, applied for a Large Scale Plan Amendment (Application Number PA-08-05-29-LS) for these lands. On January 20, 2009, this Large Scale Plan Amendment was approved by the Board of County Commissioners (Board) via Ordinance Number 2009-002 (Attachment 1) in order to have a mixture of residential and commercial uses. The amendments specifically included:

- Adding 214.09± acres into the Suburban Area of the Urban Service Area (USA).
- Concurrently reducing the USA by 92.30± acres elsewhere on the site to protect environmentally sensitive lands.
- Amending 79.60± acres removed from the USA from Low Density Residential (LDR) to Preservation (PR).
- Amending Future Land Use Map Designation (FLUM) of 1,094.70± acres to Compact Growth Mixed Use (CGMU) Type I.
- Adding Appendix III to the Future Land Use Element in the 1997-2010 Comprehensive Plan to establish that:
 - The site contains a base density of 1,831 units (inside the USA), of which 977 units are located in the Coastal High Hazard Area.
 - The site shall have a maximum residential density of 3,960 units.
 - The site shall have a maximum Floor Area Ratio (FAR) of 0.0292.

 The area which was removed from the USA shall be placed under a perpetual conservation easement.

The County's Comprehensive Plan was rewritten in 2009-2010, which was adopted on July 20, 2010 and took effect on June 15, 2011. The Compact Growth Mixed Use (CGMU) Type I FLUM category was replaced by the Compact Growth Mixed Use (CGMU); however, the approved development rights and development guidelines for the site remain unchanged.

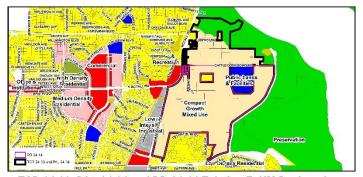
On February 23, 2021, the Board approved a Large Scale Text Amendment via Ordinance Number 2021-005 (Attachment 2) in order to amend Section 1: West County Town Center by:

- Revising 1.C: Maximum Floor Area Ratio to correct the maximum Floor Area Ratio (FAR) for this proposed development which should be 0.0292, not 0.2929.
- Revising 1.D: Perpetual Conservation Easement to clarify the timing and requirement for the recording of a Perpetual Conservation Easement.
- Amending 1.E: Master Development Plan to correct date which should be July 11, 2008, not May 15, 2008.

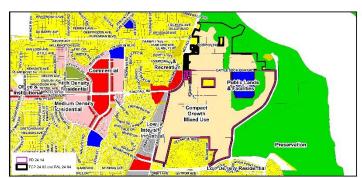
According to the application, the market demand and conditions have changed since the project was originally approved and adopted in the County's Comprehensive Plan in 2009, the applicant, who is the contract purchaser, is requesting this Text Amendment.

The applicant is concurrently seeking a Large Scale Plan Amendment (Application Number PAL-24-04), specifically,

- Amending Charlotte County FLUM Series Map #1: 2030 Future Land Use from Compact Growth Mixed
 Use (CGMU)(1,081.75± acres) and Preservation (PR) (92.39± acres) to CGMU (1,010.69± acres) and PR
 (163.45± acres).
- Amending Charlotte County FLUM Series Map #2: 2050 Framework, from Agricultural/Rural to Emerging Neighborhood for 28.01± acres of properties and 99.13± acres of properties from Emerging Neighborhood to Agricultural/Rural.
- Amending Charlotte County FLUM Series Map #3: 2030 Service Area Delineation, to extend the Urban Service Area boundary to include 28.01± acres of properties and to concurrently remove 99.13± acres of properties from the Urban Service Area.



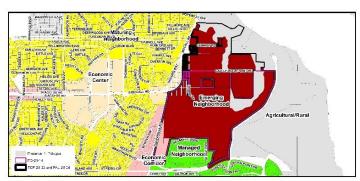
TCP-24-03, PAL-24-04 and PD-24-14 Existing FLUM Designations



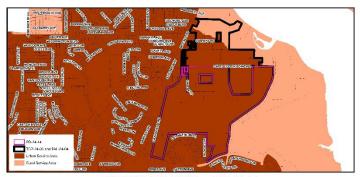
TCP-24-03, PAL-24-04 and PD-24-14 Proposed FLUM Designations



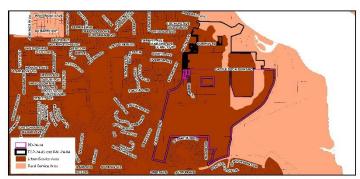
TCP-24-03, PAL-24-04 and PD-24-14 Existing Framework



TCP-24-03, PAL-24-04 and PD-24-14 Proposed Framework

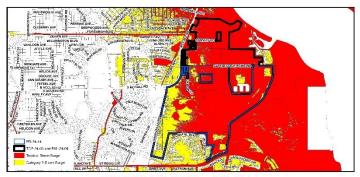


TCP-24-03, PAL-24-04 and PD-24-14 Existing Service Delineation Area



TCP-24-03, PAL-24-04 and PD-24-14 Proposed Service Area Delineation

The majority of the subject property is located in the Tropical Storm surge of the Coastal High Hazard Area (CHHA), and within both FEMA Flood Zones 8AE and 9AE.



TCP-24-03, PAL-24-04 and PD-24-14 Coastal High Hazard Areas



TCP-24-03, PAL-24-04 and PD-24-14 Flood Zones (Subject Property - 8AE and 9AE Zones)

Detailed Revisions:

• Name Change and Project Acreage

The applicant is proposing to change the project name from "West County Town Center" to "Harbor Village". The project contains approximately 1,174.14 acres; however, there is an error in the previous

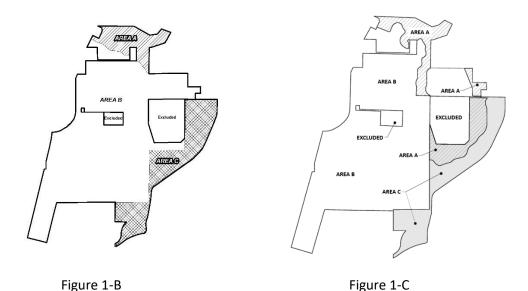
staff report, the County's Comprehensive Plan and the adopted ordinances, which show that the project contains approximately 1,187 acres. The applicant is proposing to correct that error.

• 1.A. Base Residential Density

The base density has been recalculated based on the new acreage. Therefore, the base density is now 1,790 units instead of 1,831 units. In addition, *Future Land Use (FLU) Series Map # 14: Coastal High Hazard Areas and Evacuation Routes* was updated and adopted by the Board via Ordinance Number 2018-009 in order to reflect the new storm surge zones. The majority of the subject property is now located within the Coastal High Hazard Area (CHHA). Therefore, 1,727 base density units are located in the CHHA, and Figure 1-A has been updated accordingly.

Furthermore, the County and the Water Management Districts generally no longer wish to accept easements and maintenance responsibilities. Therefore, the requirement of Perpetual Conservation Easement is proposed to be amended to only require a wetland and natural resource management plan and specific passive recreational uses which may be permitted via a Planned Development rezoning process in the preservation area. Therefore, a new paragraph is proposed to address:

1. Area A for preservation area is proposed to be amended via the requested Large Scale Plan Amendment (Application Number PAL-24-04) to increase from 92.39± acres to 163.45± acres, and Area B and Area C have been decreased, which will be shown on the newly created Figure 1-C.



2. The base density and its associated TDU requirements have been updated.

• 1.B: Maximum Residential Density

The applicant is proposing to decrease the approved maximum residential development rights by 485 units, which is consistent with the County's Comprehensive Plan, such as *Coastal Element (CST) Goal 3:**Development in High Hazard Areas*, which provides as follows: "Direct population concentrations away from the Coastal High Hazard Area (CHHA)..."

• 1.C: Maximum Floor Area Ratio

The applicant is proposing to amend the title of this subsection to "Maximum Commercial and Light Industrial Square Footage." The existing approved commercial development entitlements are 1,509,807

square feet (FAR of 0.0292 of the subject property). The applicant is proposing to add a light industrial component up to 400,000 square feet to this development and concurrently to reduce the maximum commercial development rights to 1,000,000 square feet. The developable area of the subject property has been designated as Compact Growth Mixed Use (CGMU) on the 2030 Future Land Use Map, which encourages a mixture of residential, commercial, and industrial uses. It is staff's professional opinion that the proposed change is supported by this Future Land Use Map category.

In addition, the applicant is proposing to allow for "Land Use Equivalency Matrix" as part of Planned Development (PD) rezoning to provide flexibility for non-residential development such as hotels and at the same time to make sure that the maximum square footage for light industrial shall not increase above the approved square footage for light industrial within each PD.

• 1.D: Perpetual Conservation Easement

As mentioned above, the County and the Water Management Districts generally no longer wish to accept easements and maintenance responsibilities. Therefore, the applicant is proposing to remove the required Perpetual Conservation Easement and replace this easement requirement with a Wetland and Natural Resource Management Plan to protect and preserve onsite wetlands and natural resources in perpetuity. The title of this subsection is also revised to be "Uses Permitted Within Area A As Shown on Figure 1-C above". In addition, "passive recreational activities and uses" have been defined and only permitted under a PD zoning.

• 1.E: Master Development Plan

A "Conceptual Land Use Plan" is proposed to illustrate locations for residential, commercial, mixed use, wetland, preservation, residential with water based uses, and wharf mixed use. In addition, a "Pattern Book" is proposed to establish the vision of this mixed-use development, and development and preservation principals for "recreation/open space," "preservation/open space," "saltwater marsh," "residential visioning," "commercial visioning," "mixed-use visioning," and "typical roadway cross sections."

Staff Summary:

Based upon the analysis and conclusions set forth herein, in staff's professional opinion, the application (Application No. TCP-24-03) is generally and sufficiently consistent with the vision established in Charlotte County's Comprehensive Plan, Charlotte County's Code of Laws and Ordinances, Section 163. 3177, Florida Statutes, and other applicable guidelines to be transmitted to the Florida Department of Commerce and other State review agencies for review and comment.

The Planning and Zoning Board recommendation on February 10, 2025:

A motion to forward application TCP-24-03 to the Board of County Commissioners with a recommendation of **Approval with a 3-0 vote** of transmittal of TCP-24-03 to the Florida Department of Commerce and other State review agencies for review and comment, based on the findings and analysis in the Comprehensive Planning staff memorandum dated February 1, 2025, and the evidence and testimony presented at the public hearing before the Planning and Zoning Board.

Attachment 1 Ordinance Number 2009-002

CHARLOTTE COUNTY CLERK OF THE CIRCUIT COURT OR BOOK 3507, PGS 165-174 10 pg(s) INSTR # 1961348 Doc Type GOV, Recorded 08/31/2010 at 10:51 AM \$86.50 Cashier By: MARGEC

FILED WITH THE DEPARTMENT OF STATE JANUARY 29, 2009

ORDINANCE NUMBER 2009 - 604

7

8

9

16 17

18 19

20

21

22

23

24

25

26

27

28

AN ORDINANCE PURSUANT TO SECTION 163.3184. FLORIDA STATUTES, ADOPTING A LARGE SCALE FUTURE LAND USE MAP AMENDMENT TO THE CHARLOTTE COUNTY COMPREHENSIVE PLAN FOR 1,187 ACRES MORE OR LESS OF PROPERTY LOCATED IN THE ENGLEWOOD AREA, CHARLOTTE COUNTY, FLORIDA, COMMISSION DISTRICT III; EXPANDING THE URBAN SERVICE AREA TO INCLUDE 214.09 ACRES MORE OR LESS INTO THE SUBURBAN AREA; REDUCING THE URBAN SERVICE AREA BY 92.30 ACRES MORE OR LESS ELSEWHERE ON THE SITE AND CHANGING THE FUTURE LAND USE MAP FROM LOW DENSITY RESIDENTIAL TO PRESERVATION ON 79.60 ACRES MORE OR LESS OF THOSE 92.30 ACRES; CHANGING THE FUTURE LAND USE MAP FROM PRESERVATION, PUBLIC LANDS FACILITIES, COMMERCIAL CENTER, COMMERCIAL CORRIDOR, RECREATIONAL VEHICLE PARK, AND LOW DENSITY RESIDENTIAL TO COMPACT GROWTH MIXED USE TYPE 1 ON 1,094.70 ACRES MORE OR LESS; ADDING AN APPENDIX TO THE FUTURE LAND USE ELEMENT TO DECLARE SITE SPECIFIC DEVELOPMENT STANDARDS AND LIMITATIONS; PETITION PA-08-05-29-LS, APPLICANT, DENNIS J. FULLENKAMP; PROVIDING FOR TRANSMITTAL; PROVIDING AN EFFECTIVE DATE.

29 30

RECITALS

31 32

> 33 WHEREAS, in a public hearing held on Tuesday, January 20, 2009, the

- 34 Board of County Commissioners of Charlotte County, Florida, reviewed land use
- amendment Petition PA-08-05-29-LS, which is a large scale plan amendment to the Future
- Land Use Map of the 1997-2010 Charlotte County Comprehensive Plan (such plan shall 36
- herein be referred to as "the Charlotte County Comprehensive Plan"), and which includes 37
- an appendix to the Future Land Use Element of the Charlotte County Comprehensive Plan

1

**NOTE : This Ordinance is being re-recorded to reflect the corrected Exhibit "B"

CHARLOTTE COUNTY CLERK OF CIRCUIT COURT OR BOOK 3356, PGS 2047-2056 10 pg(s) INSTR # 1824901 Doc Type GOV, Recorded 02/06/2009 at 03:34 PM

Rec. Fee: \$86.50 Cashiered By: MARIANNE Doc. #:1

1.36-09 AP

OR BOOK 3507, Page Number: 166 INSTR # 1961348 Page: 2 of 10

declaring site specific development standards and limitations which is attached hereto as 2 Exhibit "A" and by this reference provided herein; and WHEREAS, Dennis J. Fullenkamp ("Applicant") has filed Petition 3 PA-08-05-29-LS seeking a large scale plan amendment to the Future Land Use Map of the 4 Charlotte County Comprehensive Plan for 1,187 acres more or less of property located 5 East of South McCall Road (SR 776) and Gasparilla Road (CR 771), North of Delamere 6 Boulevard and Marathon Boulevard, West of Butterford Waterway, and South of the 7 Myakka River, in the Englewood area, Charlotte County, Florida, Commission District III, 8 and more fully described in Exhibit "B" attached hereto and by this reference provided 9 herein; and 10 WHEREAS, more specifically, Petition PA-08-05-29-LS is seeking to expand 11 12 the Urban Service Area to include 214.09 acres more or less into the Suburban Area; and WHEREAS, more specifically, Petition PA-08-05-29-LS is seeking to reduce 13 the Urban Service Area by 92.30 acres more or less elsewhere on the site to protect 14 environmentally sensitive lands and change the Future Land Use Map from Low Density 15 Residential to Preservation on 79.60 acres more or less of those 92.30 acres; and 16 WHEREAS, more specifically, Petition PA-08-05-29-LS is seeking to change 17 18 the Future Land Use Map from Preservation, Public Lands & Facilities, Commercial Center, Commercial Corridor, Recreational Vehicle Park, and Low Density Residential to Compact 19 20 Growth Mixed Use Type I on 1,094.70 acres more or less of the site; and WHEREAS, on August 11, 2008, Petition PA-08-05-29-LS was heard before 21 the Charlotte County Planning and Zoning Board ("P&Z Board") and, based on the findings 22 and analysis presented in the Planning Division staff report, dated July 25, 2008, regarding 23

OR BOOK 3507, Page Number: 167 INSTR # 1961348 Page: 3 of 10

- the proposed Petition PA-08-05-29-LS and the evidence presented to the P&Z Board, the
- 2 proposed amendment was found to be consistent with the Charlotte County
- 3 Comprehensive Plan and the P&Z Board recommended approval for transmittal of Petition
- 4 PA-08-05-29-LS to the Department of Community Affairs ("DCA") for an Objections,
- 5 Recommendations, and Comments report; and
- 6 WHEREAS, on September 16, 2008, Petition PA-08-05-29-LS was heard by
- 7 the Board of County Commissioners of Charlotte County, Florida ("Board"), and was
- 8 approved for transmittal to DCA for an Objections, Recommendations, and Comments
- 9 report; and
- WHEREAS, on November 24, 2008, DCA issued an Objections,
- 11 Recommendations, and Comments report which is provided in the Planning Division staff
- report dated January 2, 2009 ("Staff Report"); and
- 13 WHEREAS, after due consideration and based on the findings and analysis
- 14 presented in the Staff Report regarding Petition PA-08-05-29-LS and the evidence
- presented to the Board, the Board has found that the requirements and conditions of
- 16 Chapter 163, Florida Statutes, as they relate to this Petition, have been met, and that it is
- in the best interests of the County to approve Petition PA-08-05-29-LS with an appendix to
- the Future Land Use Element of the Charlotte County Comprehensive Plan declaring site
- specific development standards and limitations as provided in Exhibit "A."
- NOW, THEREFORE, BE IT ORDAINED by the Board of County
- 21 Commissioners of Charlotte County, Florida:
- 22 Section 1. Approval. The following petition for amendment to the Future Land
- 23 Use Map of the Charlotte County Comprehensive Plan be and hereby is approved with an

appendix to the Future Land Use Element of the Charlotte County Comprehensive Plan 1 2 declaring site specific development standards and limitations as provided in Exhibit "A": 3 Petition PA-08-05-29-LS requesting a large scale plan 4 amendment to the Future Land Use Map of the Charlotte County Comprehensive Plan for 1, 187 acres more or less of 5 property located East of South McCall Road (SR 776) and 6 Gasparilla Road (CR 771), North of Delamere Boulevard and 7 Marathon Boulevard, West of Butterford Waterway, and South 8 of the Myakka River, in the Englewood area, Charlotte County, 9 Florida, Commission District III, and more fully described in 10 Exhibit "B" attached hereto and by this reference provided 11 herein in order to: 1) expand the Urban Service Area to include 12 214.09 acres into the Suburban Area; 2) reduce the Urban 13 Service Area by 92.30 acres more or less elsewhere on the 14 site and change the Future Land Use Map from Low Density 15 Residential to Preservation on 79.60 acres more or less of 16 those 92.30 acres; and 3) change the Future Land Use Map 17 from Preservation, Public Lands & Facilities, Commercial 18 Center, Commercial Corridor, Recreational Vehicle Park, and 19 20 Low Density Residential to Compact Growth Mixed Use Type I 21 on 1,094.70 acres more or less. 22 Section 2. This plan amendment shall constitute a partial 23 waiver of Charlotte County's Transfer of Density Units Ordinance. 24 Section 3. Effective date. The effective date of this plan amendment shall 25 be the date a final order is issued by the Department of Community Affairs or the 2.6 Administration Commission finding the adopted amendment to be in compliance with 27 28 Section 163.3184, Florida Statutes, whichever occurs earlier; provided this ordinance has been filed in the Office of the Secretary of State, State of Florida. No development orders, 29 development permits, or land uses dependent on this amendment may be issued or 30

this ordinance and its attachments to the Florida Department of Community Affairs, 2555

Section 4. Transmittal. County staff is hereby directed to forward a copy of

commenced before it has become effective.

31

32

33 34 OR BOOK 3507, Page Number: 169 INSTR # 1961348 Page: 5 of 10

| 1 | Southwest Florida Regional Planning Council, 4980 Bayline Drive, 4th Floor, North For |
|--|---|
| 2 | Myers, FL 33918-3909. |
| 3 | |
| 4 | PASSED AND DULY ADOPTED this 20 day of January, 2009. |
| 5 | |
| 6 7 8 9 10 11 12 13 14 15 16 17 18 19 20 21 | BOARD OF COUNTY COMMISSIONERS OF CHARLOTTE COUNTY, FLORIDA By: |
| 223456789012345678901234 | APPROVED AS TO FORM AND LEGAL SUFFICIENCY: By June Street S. Knowlton, County Attorney LR2008-500 BB P:\wpdata\public\karen\ord\large scale\PA-08-05-29-LS.Dennis Fullenkamp |
| 44 | LR2008-500 |

OR BOOK 3507, Page Number: 170 INSTR # 1961348 Page: 6 of 10

APPENDIX III

2 3 4

A. Site-specific standards for the subject site of PA-08-05-29-LS; 1,187± acres located east of South McCall Road (SR 776) and Gasparilla Road (CR 771), north of Delamere Boulevard and Marathon Boulevard, west of Butterford Waterway, and south of the Myakka River.

10

11

12

13

14

A.1: Base Residential Density

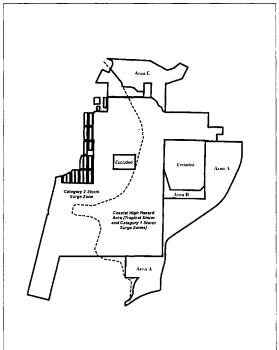
The site retains a base residential density of 1,831 units (inside the USA), of which 977 units are located in the Coastal High Hazard Area. Any increase to this base density shall require a transfer of density units as established in the Charlotte County Transfer of Density Units (TDU) ordinance. Additionally, areas A and B specified in the table below and outlined on the accompanying figure have their densities limited to those shown in the table. In conjunction with the Planned Development rezoning, the 149 units of CHHA density removed from Area C may be transferred to Areas A and B, any density beyond that amount shall come from property outside the subject site and be transferred to them in accordance with the TDU ordinance.

15 16

| | Acreage | Density Units Permitted |
|--------|---------|-------------------------|
| Area A | 214.09 | 5 |
| Area B | 20.80_ | 0 |

17 18





19 20 21

A.2: Maximum Residential Density

The site shall have a maximum residential density of 3,960 units.

22 23



1 of 2

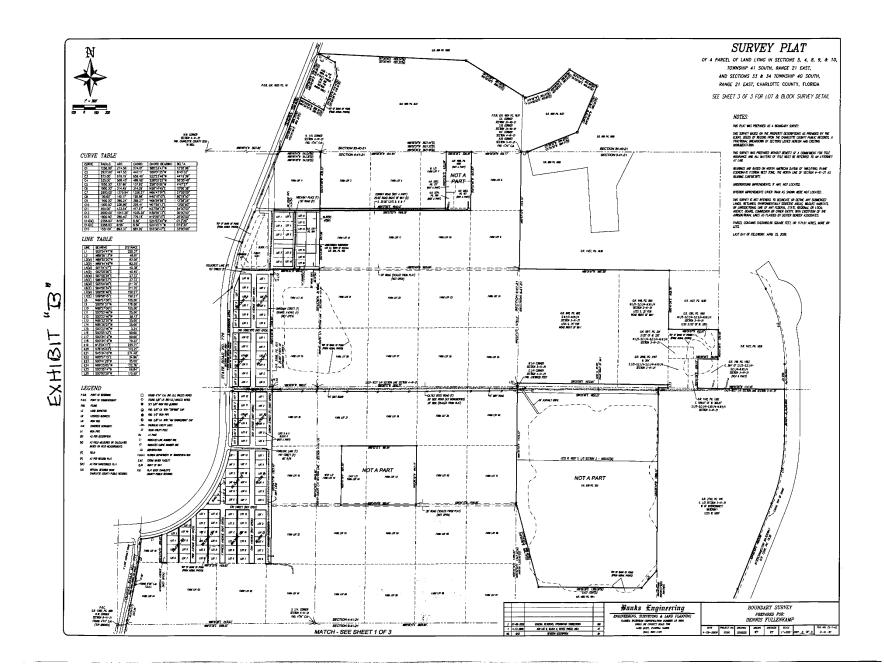
OR BOOK 3507, Page Number: 171 INSTR # 1961348 Page: 7 of 10

A.3: Maximum Floor Area Ratio
The site shall have a maximum Floor Area Ratio (FAR) of 0.0292.

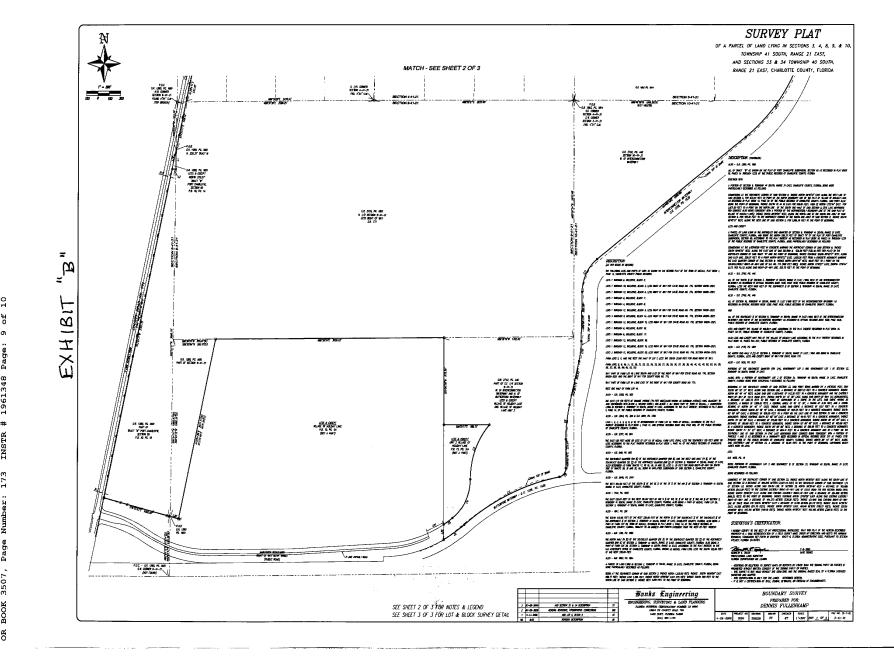
A.4: Perpetual Conservation Easement
The density from that portion of the site being removed from the Urban Service Area is being transferred to that portion of the site inside the Urban Service Area. That area shall be placed under a perpetual conservation easement, allowing no development except that it may allow some low impact recreational uses. No development permits, as that term is defined by Chapter 163.3164, State Statutes, shall be issued until the easement is placed.

Exhibit A - 2 of 2

8/21/2017



8/21/2017



8/21/2017

OR BOOK 3507, Page Number: 174 INSTR # 1961348 Page: 10 of 10

Attachment 2 Ordinance Number 2021-005



4

5

6

7

8

9

10

11

12

13

14

15

16

17

18

19

20 21

FILED WITH THE DEPARTMENT OF STATE February 34, 3031

1 ORDINANCE 2 NUMBER 2021 – 005

> **BOARD** OF COUNTY AN **ORDINANCE** OF THE COMMISSIONERS OF CHARLOTTE COUNTY, FLORIDA. PURSUANT TO SECTION 163.3184(3), FLORIDA STATUTES. AMENDING THE FUTURE LAND USE (FLU) APPENDIX VII: COMPACT GROWTH MIXED USE MASTER DEVELOPMENT PLAN BY REVISING SECTION 1: WEST COUNTY TOWN CENTER. 1.C: MAXIMUM FLOOR AREA RATIO (FAR) TO CORRECT A SCRIVENER'S ERROR OF FAR WHICH SHOULD BE 0.0292; 1.D: PERPETUAL CONSERVATION EASEMENT TO REQUIREMENT OF **PERPETUAL** CLARIFY THE CONSERVATION **EASEMENT:** AND 1.E: **MASTER** DEVELOPMENT PLAN TO CORRECT THE DATE WHICH SHOULD BE JULY 11, 2008; COMMISSION DISTRICT IV; PETITION TCP-20-05; APPLICANT: BOARD OF COUNTY COMMISSIONERS OF CHARLOTTE COUNTY, FLORIDA; PROVIDING FOR SEVERABILITY; PROVIDING AN EFFECTIVE DATE: AND PROVIDING FOR TRANSMITTAL OF ADOPTED ORDINANCE.

CHARLOTTE COUNTY CLERK OF CIRCUIT COURT OR BOOK: 4715 PAGE 581 PAGE: 1 OF 17 INSTR # 2908467 Doc Type: GOV Recordect: 2/25/2021 at 1:59 PM Rec. Fee: RECORDING \$146.00 Cashier By: CARLENEG

22 23

RECITALS

242526

27

28

29

30

31

32

33

34

35

WHEREAS, on January 20, 2009, the Board of County Commissioners of Charlotte County, Florida ("Board") adopted Ordinance Number 2009-002, which was a large scale plan amendment to the County's Comprehensive Plan to allow a mixture of residential and commercial uses on 1,187 acres more or less of property located in the West County area, known as West County Town Center; and

WHEREAS, Charlotte County Staff ("County Staff") has recently identified certain scrivener's errors and the need for clarification of the Perpetual Conservation Easement Requirement in Future Land Use (FLU) Appendix VII: Compact Growth Mixed Use Development Plan, specifically in Section 1: West County Town Center, of the

County's Comprehensive Plan; and

WHEREAS, in order to resolve the issues stated above, County Staff is proposing revisions to Future Land Use (FLU) Appendix VII: Compact Growth Mixed Use Master Development Plan which will correct the Floor Area Ratio (FAR) for the commercial development on the site, clarify the requirement of Perpetual Conservation Easement, and correct the date for the development guidelines for the West County Town Center project, all as provided by the deletion of the strike through language and addition of the underlined language in Exhibit "A" attached hereto and by this reference incorporated herein; and

WHEREAS, on November 9, 2020, Petition TCP-20-05 was heard before the Charlotte County Planning and Zoning Board ("P&Z Board") and, based on the findings and analysis provided by County Staff and the evidence presented to the P&Z Board, Petition TCP-20-05 was found to be consistent with the County's Comprehensive Plan and the P&Z Board recommended approval for transmittal of Petition TCP-20-05 to the Department of Economic Opportunity ("DEO") and other state agencies for review and comment; and

WHEREAS, in a public hearing held on Tuesday, December 8, 2020, the Board reviewed plan amendment Petition TCP-20-05 and, based on the findings and analysis provided by County Staff regarding the amendment and the evidence presented to the Board, approved transmittal of Petition TCP-20-05 to DEO and other state agencies for review and comment; and

WHEREAS, Petition TCP-20-05 was transmitted to DEO and other state agencies for review and comment; and

WHEREAS, any comments received by the reviewing agencies have been considered and addressed by the Applicant and incorporated into the findings and analysis provided by County Staff; and

WHEREAS, after due consideration regarding Petition TCP-20-05 in a public hearing held on February 23, 2021, and based on the findings and analysis presented to the Board, the Board has found that the proposed amendments are consistent with the County's Comprehensive Plan, and that the requirements and conditions of Chapter 163, Florida Statutes, as they relate to this Petition have been met, and that it is in the best interests of the County to approve Petition TCP-20-05.

NOW, THEREFORE, BE IT ORDAINED by the Board of County Commissioners of Charlotte County, Florida:

Section 1. Approval. Petition TCP-20-05 requesting a large scale plan amendment to the County's Comprehensive Plan by amending Future Land Use (FLU) Appendix VII: Compact Growth Mixed Use Master Development Plan by revising Section 1: West County Town Center, 1.C: Maximum Floor Area Ratio (FAR) to correct a scrivener's error of FAR which should be 0.0292; 1.D: Perpetual Conservation Easement to clarify the requirement of Perpetual Conservation Easement; and 1.E: Master Development Plan to correct the date which should be July 11, 2008; all as shown by the deletion of the strike through language and addition of the underlined language in Exhibit "A", which is attached hereto and by this reference provided herein.

Section 2. Severability. If any section, subsection, clause, phrase, or provision of this ordinance is for any reason held invalid or unconstitutional by any court or

body of competent jurisdiction, such holding shall not be construed to render the remaining provisions of this ordinance invalid or unconstitutional.

Section 3. Effective date. The effective date of this plan amendment, if the amendment is not timely challenged, shall be 31 days after the state land planning agency notifies the local government that the plan amendment package is complete. If timely challenged, this amendment shall become effective on the date the state land planning agency or the Administration Commission enters a final order determining this adopted amendment to be in compliance. No development orders, development permits, or land uses dependent on this amendment may be issued or commence before it has become effective. If a final order of noncompliance is issued by the Administration Commission, this amendment may nevertheless be made effective by adoption of a resolution affirming its effective status, a copy of which resolution shall be sent to the state land planning agency.

Section 4. Transmittal. County Staff is hereby directed to forward a copy of this Ordinance and its attachments to the Department of Economic Opportunity, 107 East Madison Street, Tallahassee, FL 32399-4120, and to the Executive Director, Southwest Florida Regional Planning Council, 1400 Colonial Boulevard, Suite 1, Fort Myers, FL 33907.

| 102 | PASSED AND DULY ADOPTED this 23rd day of February, 2021. |
|--|--|
| 103 | |
| 104 105 106 107 108 109 110 111 112 113 114 115 | BOARD OF COUNTY COMMISSIONERS OF CHARLOTTE COUNTY FLORIDA By: William G. Truex Charlinging William G. Truex Charlinging G. Truex Charling |
| 116 117 118 119 | Board of County Commissioners By McChille Berardin |
| 120 121 122 123 124 125 126 127 | APPROVED AS TO FORM AND LEGAL SUFFICIENCY: By: Janette S. Munnett |
| 8901234567890123456 111111111111111111111111111111111111 | Janette S. Knowlton, County Attorney LR2020-0654 |

FLU APPENDIX VII: COMPACT GROWTH MIXED USE MASTER DEVELOPMENT PLAN

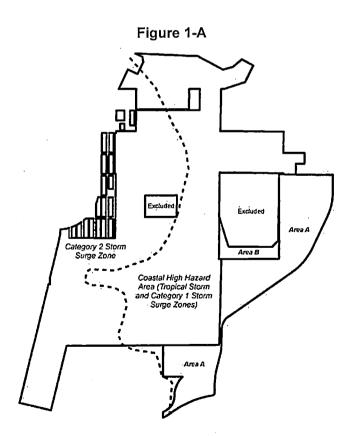
Section 1: West County Town Center

1. Site-specific standards for the subject site of PA-08-05-29-LS; 1,187± acres located east of South McCall Road (SR 776) and Gasparilla Road (CR 771), north of Delamere Boulevard and Marathon Boulevard, west of Butterford Waterway, and south of the Myakka River.

1.A: Base Residential Density

The site retains a base residential density of 1,831 units, of which 977 units are located in the Coastal High Hazard Area. Any increase to this base density shall require a transfer of density units as established in the Charlotte County Transfer of Density Units (TDU) ordinance. Additionally, the areas specified in the table below and outlined on the accompanying Figure 1-A, below, have their densities limited to those shown in the table until such time that density units from property outside the subject site is transferred to them in accordance with the TDU ordinance.

| | Acreage | Density Units Permitted |
|--------|---------|-------------------------|
| Area A | 214.09 | 5 |
| Area B | 20.80 | 0 |



Future Land Use Appendix VII – Compact Growth Mixed Use Master Development Plan

Adoption Date: February 23, 2021



Page - 2

1.B: Maximum Residential Density

The site shall have a maximum residential density of 3,960 units.

1.C: Maximum Floor Area Ratio

The site shall have a maximum Floor Area Ratio (FAR) of 0.0292.

1.D: Perpetual Conservation Easement

The base density for the site was 1,672 units. As shown on Figure 1-B, below, the density from Area A which was removed from the Urban Service Area via the adoption process for Application PA-08-05-29-LS of the site is being was removed and transferred to Area B of the site. Therefore, the base density for the site could be increased to 1,831 units only if Area A shall be placed under a perpetual conservation easement, allowing no development except that it may allow some low impact recreational uses. No development permits, as that term is defined by Chapter 163.3164, Florida Statutes, shall be issued for any residential development over 1,672 units until either: 1) the recordation of a perpetual conservation easement restricting development on Area A to low impact recreational uses only, in which case, 159 units will be added to the base density, increasing the base density to 1,831 units; or 2) a transfer of units in accordance with the County's Land Development Regulation, Section 3-9-150, Transfer of Density Units (TDU)until the easement is placed.

AREA B AREA C


Figure 1-B

Future Land Use Appendix VII - Compact Growth Mixed Use Master Development Plan Adoption Date: February 23, 2021

CHARLOTTE 2050

1.E: Master Development Plan

The West County Town Center conceptual plan and development guide, dated 5/1507/11/08, is hereby adopted into this Plan.



EXHIBIT


Last and the second s

Planming Principles for Good Community Design


- 1. Well organized neighborhoods are the basic building blocks of a unique community.
- 2. Neighborhoods have a discernible center such as a park or square.
- 3. Neighborhoods are limited in size. Ideally the edge of the neighborhood is no more than a 5 minute walk from its center – approximately ¼ mile. Block lengths should remain less than 600 LF.
- Street pattern is conceived as an interconnected NETWORK which provides multiple routes of travel from one area to another. These streets are defined by a hierarchy which includes boulevards, commercial streets, residential streets, lanes etc....
- 5. Enduring and timeless communities have a mix of land uses and housing types. The mix and placement of density encourages a diversity of home types, lifestyles, income levels, varied housing price points and overall variety.
- 6. Buildings shall relate to the streets and public open space networks to encourage pedestrian activity and define a sense of place.
- Open Space Corridors and Connectivity define the boundaries of neighborhoods, while at the same time serving to connect them. Commonly these take the form of boulevards, open space connectors or naturalized areas.
- 8 Parks and squares are distributed throughout the community. There is both a variety in and a discernible hierarchy among these spaces.
- g. Equal consideration is given to all modes of transportation public transit, the car, bicycles, and pedestrians. Tree lined streets are designed with appropriately sized right-of-ways that accommodate cars while encouraging bicycle and pedestrian activity.













Creating Livable Streets


- Streets are a major part of the public realm and play a key role in placemaking for livable environments

 Context sensitive design – streets are designed appropriately
- according to the adjacent land uses
- An interconnected network allows for reduction in pavement widths, thus creating human scaled streets

 Multiple access routes to each location in the community spreads
- trips
- Concept of shared space where streets are designed with all users/
- modes in mind pedestrians, bicyclists and automobiles • Defined hierarchy of residential streets, lanes, avenues, main streets, drives and boulevards
- Design speeds closely match the street type, vehicle use and proposed speed limit
- On-street parking is encouraged for functional purposes as well as for traffic calming
- Planting strips and street trees are standard



Retail Edges




Median Parks

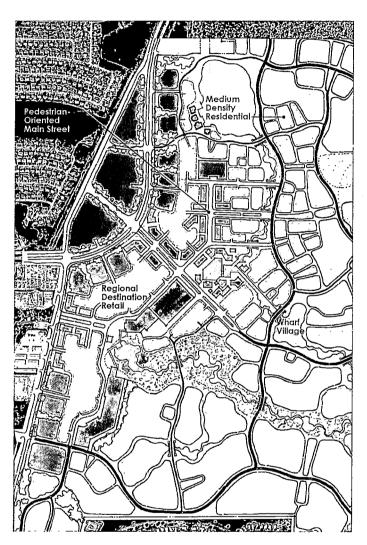


Residential Scale




Commercial Districts





Commercial Character





DIAGONAL PARKING

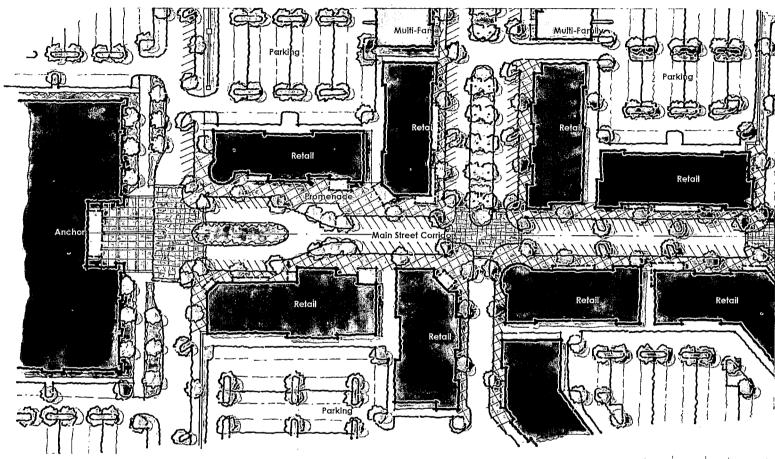
PEDESTRIAN PROMENADE

OUTDOOR DINING

The project has the opportunity to fill many retail needs, as the surrounding communities have minimal commercial services available. These include big box tenants, smaller shop retailers and restaurants. All of these are designed as part of an integrated, walkable environment that fits within the greater context of the community.

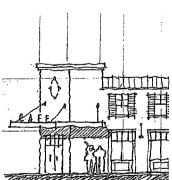







Pedestrian Oriented Retail Environments


- Reminiscent of old downtown "main streets."
- Buildings are brought close to the street are typically two-story or an exaggerated single story that form a "building wall" which defines the public realm.
- Ample space is provided for a pedestrian promenade along the front of the shops which includes café seating, street trees, planters, benches, seat walls, music, unique shop signage, pedestrian scaled lighting, small fountains etc... All of these help to create a lively, activated edge along the front of the shops that expands the pedestrian experience beyond shopping.
- Parking is provided via diagonal spaces on the main street in front of the shops or in parking lots located behind the buildings.









sdrivind 24 zwandpitz prottz Britania Britania

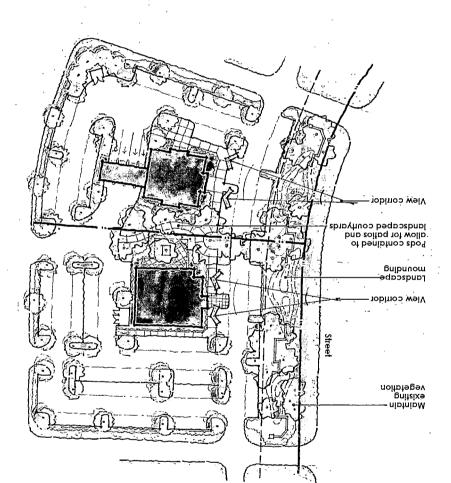


Building wall



Corner treatments






Residential Neighborhood Character

- Fine grained mix of housing densities, products, types and styles
- Some TND (traditional neighborhood development)
 neighborhoods are located closest to commercial area
- Houses address the street and public realm in an appropriate fashion
- Basic rules of architectural proportion for various architectural styles are adhered to
- Garages are recessed or side loaded (in front loaded lot conditions) or front onto an alley (closest to commercial area)





Conventional neighborhood home



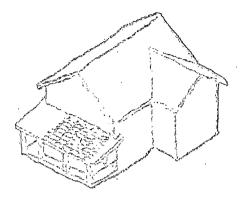


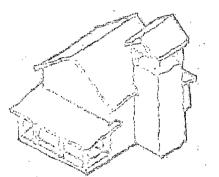


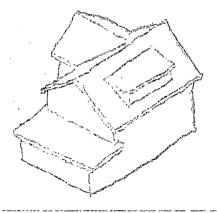


Recessed garages








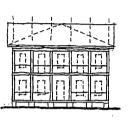




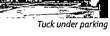















Attached homes 9





RON DESANTIS Governor

LAUREL M. LEE Secretary of State

February 24, 2021

Mr. Roger D. Eaton Clerk of the Circuit Court County Comptroller Charlotte County 18500 Murdock Circle, Room 416 Port Charlotte, Florida 33948

Attention: Ms. Michelle DiBerardino

Dear Mr. Eaton:

Pursuant to the provisions of Section 125.66, Florida Statutes, this will acknowledge receipt of your electronic copy of Charlotte County Ordinance No. 2021-005, which was filed in this office on February 24, 2021.

Sincerely,

Ernest L. Reddick Program Administrator

ELR/lb



PUBLISHER'S AFFIDAVIT OF PUBLICATION STATE OF FLORIDA COUNTY OF CHARLOTTE:

Before the undersigned authority personally appeared Melinda Prescott, who on oath says that she is the Legal Advertising Representative of the Sun Newspapers, a newspaper published at Charlotte Harbor in Charlotte County, Florida; that the attached copy of advertisement, being a Legal Notice that was published in said. newspaper in the issue(s)

02/08/2021

as well as being posted online at www.yoursun.com and www.floridapublicnotices.com. Affiant further says that the said newspaper is a newspaper published at Charlotte Harbor, in said Charlotte County, Florida, and that the said newspaper has heretofore been continuously published in said Charlotte County, Florida, Sarasota County, Florida and DeSoto County, Florida, each day and has been entered as periodicals matter at the post office in Punta Gorda, in said Charlotte County, Florida, for a period of 1 year next preceding the first publication of the attached copy of advertisement; and affiant further says that he or she has neither paid nor promised any person, firm or corporation any discount, rebate, commission or refund for the purpose of securing this advertisement for publication in the said newspaper.

Sworn and subscribed before me this 8th

day of February, 2021.

Personally known X Identification



NOTICE OF PUBLIC MEETING AND HEAKING FOR ONE OR MICKE OF THE FOLLOWING MATTERS: PROPOSED CHANGES TO THE FUTURE LAND USE MAP AND COMPREHENSIVE PLAN ELEMENTS, DEVELOPMENTS OF REGIONAL IMPACT OR CHANGES THERETO, REZONINGS, TRANSFER OF DENSITY UNITS (TDU), PRELIMINARY AND FINAL PLATS, DEVELOPER AGREEMENTS, STREET AND PLAT VACATIONS, DRC FINAL DETAIL PLANS OR CHANGES THERETO, TEXT AMENDMENTS AND STREET NAMING

A PUBLIC MEETING AND HEARING ON PROPOSALS AND PETITIONS AS DESCRIBED BELOW WILL BE CONDUCTED BY THE BOARD OF COUNTY COMMISSIONERS AT A REGULAR MEETING ON TUESDAY, February 23, 2021, at 2:00 P.M. OR AS SOON THEREAFTER AS THE MATTER MAY BE HEARD DURING THE COURSE OF ACTION. THE MEETING AND HEARING WILL BE HELD IN COMMISSION CHAMBERS, ROOM 119, FIRST FLOOR, BUILDING A, THE CHARLOTTE COUNTY ADMINISTRATION CENTER, 18500 MURDOCK CIRCLE, PORT CHARLOTTE, FLORIDA. THE BOARD IS NOT BOUND TO CONSIDER THE PETITIONS IN THE ORDER LISTED IN THIS NOTICE. ANY OF THESE PETITIONS MAY BE CONSIDERED AS SOON AS THE MEETING COMMENCES.

COPIES OF SAID PETITIONS WITH COMPLETE LEGAL DESCRIPTIONS AND SUBSEQUENT STAFF REPORTS WILL BE AVAILABLE FOR REVIEW AT THE CHARLOTTE COUNTY COMMUNITY DEVELOPMENT DEPARTMENT AND ALL CHARLOTTE COUNTY PUBLIC LIBRARIES. A MEETING AGENDA AND PETITION PACKETS MAY BE REVIEWED AT THE FOLLOWING INTERNET ADDRESS: http://www.charlottecountyfl.gov/boards-committees/planning-zoning-board/agenda.stml

ALL INTERESTED PERSONS ARE URGED TO ATTEND. THE PUBLIC IS WELCOME TO SPEAK; TIME LIMITS ARE SET BY BOARD RULES. IF YOU HAVE SPECIFIC QUESTIONS OR COMMENTS, YOU ARE ENCOURAGED TO CONTACT A STAFF PERSON AT ANY TIME IN ADVANCE OF THE PUBLIC HEARING(S). PLEASE CALL 941-764-4903 AND MENTION THE PETITION NUMBER OF THE MATTER YOU WISH TO DISCUSS.

PETITIONS

LAND USE REGULAR AGENDA

PA-19-08-17 Legislative Commission District I

Pursuant to Section 163.3184(3), Florida Statutes, adopt a Small-scale Plan Amendment to change Charlotte County FLUM Series Map #1: 2030 Future Land Use, from Low Density Residential (LDR) to High Density Residential (HDR), increasing density from 37 units to 112 units; for property located at 24258 Harborview Road and 4088 Oakview Drive, in the Port Charlotte area, containing 7.48± acres; Commission District I; Petition No. PA-19-08-17; Applicant: P. F. Poinciana LLC; providing an effective date.

PD-20-00002 Quasi-Judicial Commission District I

An Ordinance pursuant to Section 125.66, Florida Statutes, amending the Charlotte County Zoning Atlas from Residential Multifamily 5 (RMF-5) to Planned Development (PD), increasing density from 37 units to 112 units, for property located at 24258 Harborview Road and 4088 Oakview Drive, in the Port Charlotte area, containing 7.48± acres; Commission District I, Petition No. PD-20-00002; Applicant: P. F. Poinciana LLC; providing an effective date.

FP-20-10-14 Quasi-judicial Commission District V

Casto Port Charlotte Cochran, LLC has requested Preliminary & Final Plat approval for a two-lot commercial subdivision to be named Veterans Corner. The site is 1.32 ± acres and located south of Kenilworth Boulevard, north of Veterans Boulevard, east of the Pellam Waterway, and west of Cochran Boulevard, in the Port Charlotte area.

FP-20-11-17 Ouasi-judicial Commission District I

and the second second of the s

Blue Broadway Land, LLC. has requested Preliminary and Final Plat approval for a Two-lot subdivision to be named, Jacaranda. The site is 15.48 ± acres and is located at 1200 Loveland Boulevard, within the Sandhill DRI, in the Port Charlotte area.

Legislative

Commission District III

Michael & Lynda Lee is requesting to vacate an undeveloped portion of Pelican Road, within Pine Lake Subdivision, a total of 0.18 ± acres as recorded in Plat Book 3, Page 37B, of the Public Records of Charlotte County, Florida, and located south of Cypress Road, north and east of Placida Road, and west of Everington Road, in the West County area.

TLDR-20-05 Revisions to Earthmoving Code

Legislative

Countywide

An Ordinance of the Board of County Commissioners of Charlotte County, Florida, amending Charlotte County Code Chapter 3-5, Planning and Development, Article XXIII: Earthmoving by renaming Section 3-5-477 from "Operation standards" to "Operation standards; Public Nuisance; Enforcement and Remedies", and Section 3-5-489 from "Earthmoving permit modifications" to "Modifications to approved permits"; deleting Section 3-5-483: Roadway service life reduction fee (RSLR) in their entirety; and revising Section 3-5-473: Application requirement, Section 3-5-474: Staff review and action, Section 3-5-475: Nonconformities, Section 3-5-476: Exempt earthmoving operations, Section 3-5-477: Operation standards; Public Nuisance; Enforcement and Remedies, Section 3-5-478: Standard earthmoving and construction permits, Section 3-5-479: Specific earthmoving permits, Section 3-5-481: Specific earthmoving permit application requirements, Section 3-5-482: Performance assurance for land reclamation (PALR), Section 3-5-484: Specific earthmoving permit process and procedures, Section 3-5-489: Modifications to approved permits, Section 3-5-490: Earthmoving permit inspections, and Section 3-5-493: Earthmoving permit violations; providing for inclusion in the Charlotte County Code; providing for conflict with other ordinances; providing for severability; and providing for an effective date. Applicant: Charlotte County Board of County Commissioners.

TCP-20-05 Legislative Commission District IV

Pursuant to Section 163.3184(3), Florida Statutes, adopt a Large-scale Plan; the request is to amend Future Land Use (FLU) Appendix VII: Compact Growth Mixed Use Master Development Plan by revising Section 1: West County Town Center, 1.C: Maximum Floor Area Ratio (FAR) to correct a scrivener error of FAR which should be 0.0292; 1.D: Perpetual Conservation Easement to clarify the requirement of Perpetual Conservation Easement, and 1.E: Master Development Plan to correct date which should be July 11, 2008; Commission District IV; Petition No. TCP-20-05; Applicant: Charlotte County Board of County Commissioners; providing an effective date.

PD-20-00008 Quasi-Judicial Commission District II

An Ordinance pursuant to Section 125.66, Florida Statutes, amending the Charlotte County Zoning Atlas from Planned Development (PD) to PD to allow for development of a manufactured home community, increasing density from six units to 230 units, for property located at 12150 Burnt Store Road, in the Burnt Store Area Plan area and in the Punta Gorda area, containing 68.43± acres; the subject property is part of the property for a PD rezoning, Ordinance Number 2007-059, which contains 78.56± acres; Commission District II; Petition No. PD-20-00008; Applicant: Simple Life Ventures, LLC; providing an effective date.

Z-20-32-22 Quasi-Judicial Commission District II

An Ordinance pursuant to Section 125.66, Florida Statutes, amending the Charlotte County Zoning Atlas from Planned Development (PD) to Residential Estate 1 (RE-1), for property located at 12100 Burnt Store Road, in the Burnt Store Area Plan area and in the Punta Gorda area, containing 10.04± acres; Commission District II; Petition No. Z-20-32-22; Applicant: Charlotte County Board of County Commissioners; providing an effective date.

PD-20-00007 Quasi-Judicial Commission District IV

An Ordinance pursuant to Section 125.66, Florida Statutes, amending the Charlotte County Zoning Atlas from Planned Development (PD) to Planned Development (PD), this is a major modification to an approved PD Concept Plan and its associated PD conditions via Ordinance Number 2017-004; for property located northeast of Biscayne Drive, southeast of the Crestwood Waterway, east of Tulip Street, and, northwest of El Jobean Road (SR 776), south and southwest of Murdock Village, and northwest of Charlotte County Fairgrounds, in the Port Charlotte area, containing 125.40± acres; Commission District IV; Petition No. PD-20-00007 Applicant: Lennar Homes, LLC; providing an effective date.

SHOULD ANY AGENCY OR PERSON DECIDE TO APPEAL ANY DECISION MADE BY THE BOARD WITH RESPECT TO ANY MATTER CONSIDERED AT SUCH MEETING, A RECORD OF THE PROCEEDING, AND FOR SUCH PURPOSE, A VERBATIM RECORD OF THE PROCEEDING IS REQUIRED, WHICH RECORD INCLUDES THE TESTIMONY AND EVIDENCE UPON WHICH THE APPEAL IS TO BE BASED.

Charlotte County Board of County Commissioners does not discriminate on the basis of disability. This nondiscrimination policy involves every aspect of the County's functions, including access to and participation in meetings, programs and activities. FM Sound Enhancement Units for the Hearing Impaired are available at the Front Security Desk, Building A of the Murdock Administration Complex. Anyone needing other reasonable accommodation or auxiliary aids and services please contact our office at 941.764.4191, TDD/TTY 941.743.1234, or by email to David.Lyles@CharlotteCountyFL.gov.



Publish: February 8, 2021

adno=3784299-1

FLU APPENDIX VII: COMPACT GROWTH MIXED USE MASTER DEVELOPMENT PLAN

Section 1: West County Town Center Harbor Village

1. Site-specific standards for the subject site of PA-08-05-29-LS <u>and revised pursuant to PAL-24-04</u>; 1,1871,174.14± acres located east of South McCall Road (SR 776) and Gasparilla Road (CR 771), north of Delamere Boulevard and Marathon Boulevard, west of Butterford Waterway, and south of the Myakka River.

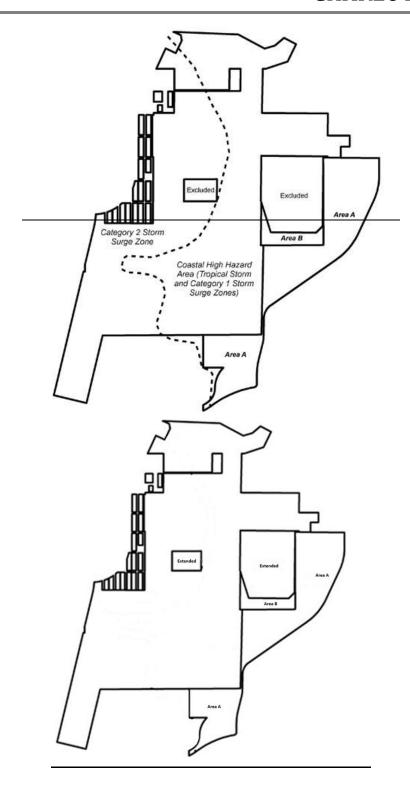
1.A: Base Residential Density

The site retains a base residential density of <u>1,831_1,790</u> units, of which <u>977_1,727</u> units are located in the Coastal High Hazard Area. Any increase to this base density shall require a transfer of density units as established in the Charlotte County Transfer of Density Units (TDU) ordinance. Additionally, the areas specified in the table below and outlined on the accompanying Figure 1-A, below, have their densities limited to those shown in the table until such time that density units from property outside the subject site is transferred to them in accordance with the TDU ordinance. <u>Figure 1-A</u>, below represents the property at the time of the original CGMU application.

| | Acreage | Density Units Permitted |
|--------|---------|-------------------------|
| Area A | 214.09 | 5 |
| Area B | 20.80 | 0 |

Figure 1-A

Future Land Use Appendix VII – Compact Growth Mixed Use Master Development Plan Transmittal Date: March 25, 2025



As shown on Figure 1-B, below, the density from Area A which was removed from the Urban Service Area via the adoption process for Application PA-08-05-29-LS of the site was removed

and transferred to Area B of the site. Subsequently, Area A has been amended via PAL-24-04 to increase from 92.39± acres to 163.45± acres, and Area B and Area C have been decreased as shown on Figure 1-C. Therefore, the base density for the site may be increased to 1,790 units only if Area A is rezoned to Planned Development (PD) allowing no development except that it may allow some low impact recreational uses/passive recreational uses. No development permits, as that term is defined by Chapter 163.3164, Florida Statutes, shall be issued for any residential development over 1,631 units until either: 1) a PD ordinance restricting development on Area A to low impact recreational uses/passive recreational uses only, in which case, 159 units will be added to the base density, increasing the base density to 1,790 units; or 2) a transfer of density units in accordance with the County's Land Development Regulation, Section 3-9-150, Transfer of Density Units (TDU) is approved by the Board of County Commissioners.

Figure 1-B

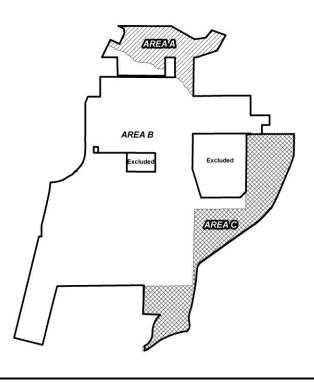
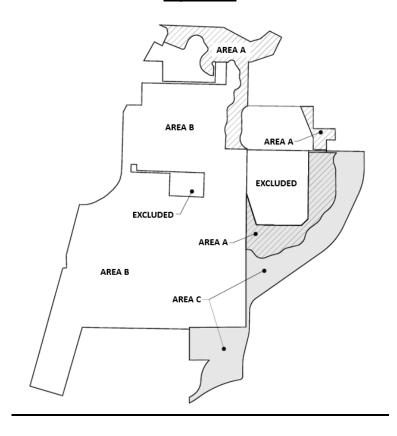


Figure 1-C



1.B: Maximum Residential Density

The site shall have a maximum residential density of 3,960 3,475 units.

1.C: Maximum Floor Area RatioCommercial and Light Industrial Square Footage

The site shall have a maximum—Floor Area Ratio (FAR) of 0.0292 of 1,000,000 square feet of commercial uses and 400,000 square feet of light industrial uses. Non-residential land uses approved by a Planned Development (PD) rezoning may be increased in one land use category and concurrently reduced in another land use category via approved Land Use Equivalency Matrix which is adopted as part of the PD rezoning Ordinance. Notwithstanding the foregoing, the maximum square footage for light industrial shall not increase above the approved square footage for light industrial within the PD Ordinance.

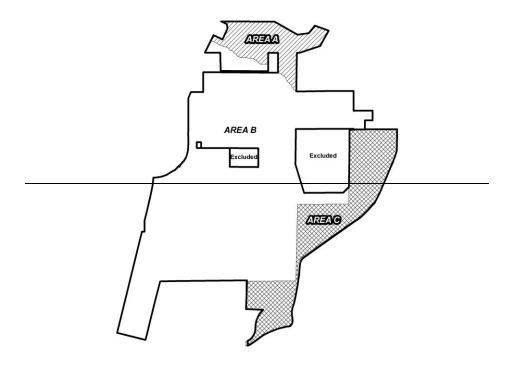
1.D: Perpetual Conservation Easement Uses Permitted Within Area A As Shown on Figure 1-C above

Area A must be designated as Preservation in perpetuity and a Wetland and Natural Resource Management Plan is required to protect and preserve onsite wetlands and natural resources in perpetuity. The base density for the site was 1,672 units. As shown on Figure 1-B, below, the density from Area A which was removed from the Urban Service Area via the adoption process

for Application PA-08-05-29-LS of the site was removed and transferred to Area B of the site. Therefore, the base density for the site could be increased to 1,831 units only if Area A be placed under a perpetual conservation easement, allowing no development except that it may allow some low impact recreational uses. No development permits, as that term is defined by Chapter 163.3164, Florida Statutes, shall be issued for any residential development over 1,672 units until either: 1) the recordation of a perpetual conservation easement restricting development on Area A to low impact recreational uses only, in which case, 159 units will be added to the base density, increasing the base density to 1,831 units; or 2) a transfer of units in accordance with the County's Land Development Regulation, Section 3-9-150, Transfer of Density Units (TDU).

Passive recreational activities and uses are permitted as part of PD rezoning. Passive recreational activities and uses are characterized by a natural resource emphasis and non-motorized activities. These activities or uses are deemed to have minimal negative impacts on natural resources; or are consistent with preservation, enhancement, restoration and maintenance goals for the purpose of habitat conservation. Examples of passive recreational activities and uses include, but are not limited to, bird watching and nature study, picnicking, hiking, fishing and hunting, where appropriate.

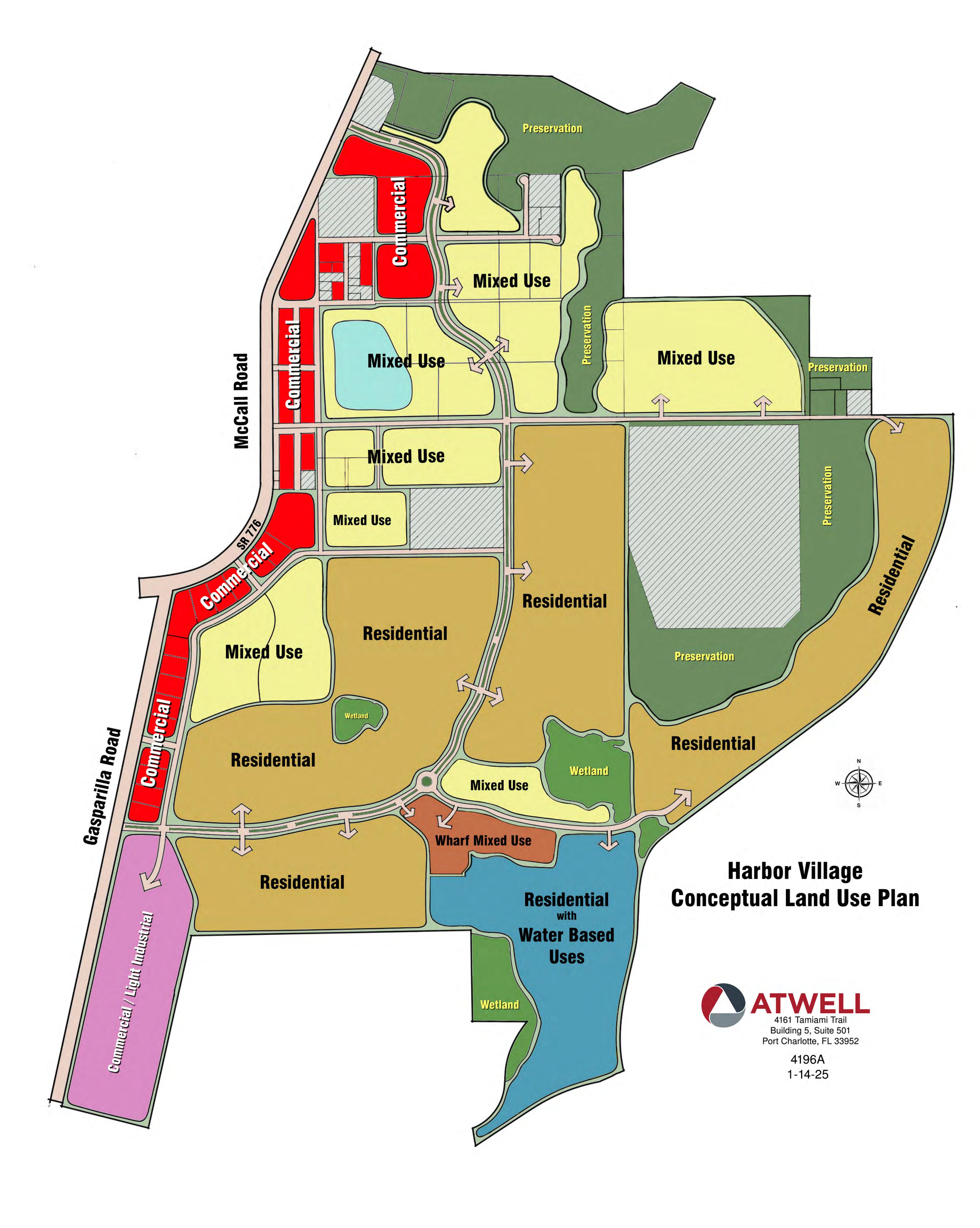
Figure 1-B



1.E: Master Development Plan

The West County Town Center conceptual plan and development guide, Harbor Village Master Land Use Plan/Pattern Book dated 07/11/08 January 2025, is hereby adopted as Exhibit 1 into this Plan.

Exhibit 1





MARONDA HOMES PAGE: 3

HARBOR VILLAGE

"the pinnacle of coastal elegance and modernity"

Embrace a lifestyle where the waterfront isn't mere scenery; it's an integral part of daily life—a playground for water enthusiasts and fishing aficionados alike. However, Harbor Village transcends mere residential offerings; it's a meticulously crafted ecosystem where retail, commercial services, and communal spaces seamlessly intertwine, fostering a vibrant, walkable community. From sundrenched promenades to bustling commercial hubs, every facet of Harbor Village is meticulously designed to enrich lives. It's not just a place to reside; it's a home where the serene melody of the ocean harmonizes with the lively pulse of a thriving local community.





MARONDA HOMES PATTERN & VISIONING PACKAGE TVI PLANNING & LANDSCAPE ARCHITECTURE





)]

Illustrative Concept Plan

COMMERCIAL:

Discover a community where convenience is paramount. With sleek office spaces fostering creativity and collaboration at its core, and chic retail storefronts just steps away, residents enjoy unparalleled access to personal services and daily essentials. Imagine the ease of having your favorite shops just a short stroll from your front door, ensuring that every errand is effortlessly completed within the vibrant pulse of your neighborhood.

COMMERCIAL/LIGHT INDUSTRIAL:

Discover a community where convenience reigns supreme. With modern office spaces and chic retail storefronts just steps away, residents enjoy unparalleled access to local goods, services, and employment opportunities. Our commitment to non-residential areas within the plan enhances the balance of land uses and reduces Vehicle Miles Traveled (VMT), aligning perfectly with the benefits of mixed-use projects.

WHARF MIXED USE:

Experience the dynamic lifestyle at The Wharf Mixed Use tract, located at the southern limits of the project. Integrating public marina facilities with up to 500 wet and dry boat slips per the Manatee Protection Plan, this area will feature highly amenitized civic spaces, commercial retail, restaurants, and potentially residential uses. Designed to create a true destination resort marina concept, residents of the project and Southwest Charlotte alike will enjoy waterfront living at its finest.

RESIDENTIAL:

A place where the West Indies style seamlessly intertwines with the modern comforts of luxury living. This residential community stands as a testament to the artistry of design while being a place to explore, thrive, and connect.

RESIDENTIAL WITH WATER-BASED USES:

Anchored by state-of-the-art public boat ramps and surrounded by a bustling pedestrian district, this space offers more than just a place to moor; it presents an interesting lifestyle possibility. A place of seamless integration of waterfront living and community connection.

MIXED USE:

Experience the allure of living amidst the pulse of activity. From the seamless blend of live-work lofts to the vibrant array of nearby retail and dining venues, each mixed-use lot epitomizes the essence of contemporary living. Picture yourself steps away from fine dining and premier shopping destinations, where every indulgence is within reach, enriching your daily life with effortless luxury and convenience.

MARONDA HOMES PATTERN & VISIONING PACKAGE

PAGE: 6 PATTERN & VISIONING PACKAGE



02


Connection Plan














PAGE: 8 HARBOR VILLAGE RVI PLANNING & LANDSCAPE ARCHITECTURE



Recreation | Open Space Plan

Amidst the sprawling parks and tranquil greenways, lies an invitation to embrace the outdoors. This network of greenways and recreation space not only offers residents a sanctuary of natural beauty but also serves as the connective tissue binding together the diverse elements of the greater community. This recreation plan embodies the transformative power of nature, where every open space serves as a gateway to a life lived in harmony with the world around us.



















Preserve | Open Space Plan

From the tranquil shores of freshwater lakes to the untamed beauty of native habitats, each preserve serves as a refuge where native species thrive and where visitors can explore and appreciate unspoiled nature.

MARONDA HOMES PAGE: 10 PATTERN & VISIONING PACKAGE RVI PLANNING & LANDSCAPE ARCHITECTURE














Modern Coastal









05

Residential Visioning

Vernacular

Characterized by its graceful lines, light colors, and airy spaces, this architectural style encapsulates the essence of island life. From the iconic railing detailing to the inviting porches, modern roof components, and colorful shutters, each element works in harmony to create a sense of place. West Indies architecture blurs the lines of interior and exterior and creates inviting connections between home and nature.


























MARONDA HOMES PAGE: 12 PATTERN & VISIONING PACKAGE













06

Commercial Visioning


From chic boutiques with wood detailing to bustling cafes that echo with the laughter, each establishment embodies the spirit of coastal living reimagined. Echoing the nostalgia of old downtown main streets, amidst ample space for pedestrian promenades and café seating, street trees sway gently beside planters and benches, while the air hums with the melodies of live music and the tranquil murmur of small fountains. Along the shops, a lively, activated edge thrives, where each storefront promises an experience, weaving together tradition and innovation in a vibrant tapestry of community life.



MARONDA HOMES PAGE: 15

PAGE: 14

PAGE: 15











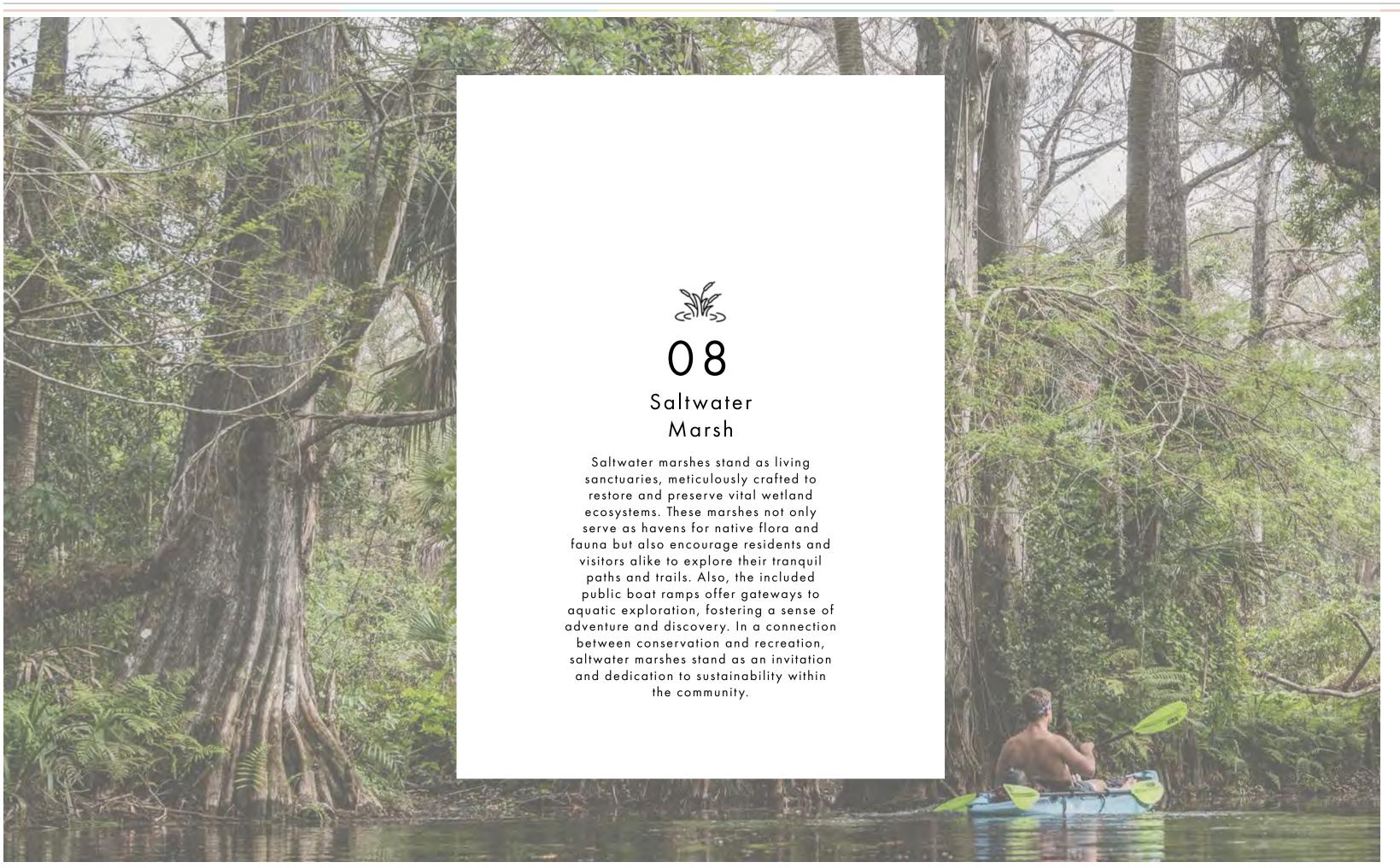




Harbor Village boasts pedestrianfriendly streets, interconnected networks,
and multiple access routes tailored for
pedestrians, bikers, and automobiles
alike, ensuring seamless connectivity
and accessibility for all. Nestled
within this dynamic setting are mixeduse opportunities that extend beyond
commercial ventures, including charming
shops imbued with local flair and serene
boat docks and ramps.

Residents are seamlessly integrated into this vibrant ecosystem, offering a lifestyle where stepping outside means immersing oneself in the heart of downtown, embracing the allure of Southwest Florida, and discovering boundless possibilities.

MARONDA HOMES PATTERN & VISIONING PACKAGE RVI PLANNING & LANDSCAPE ARCHITECTURE



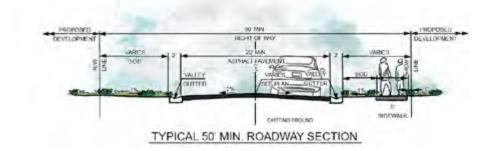


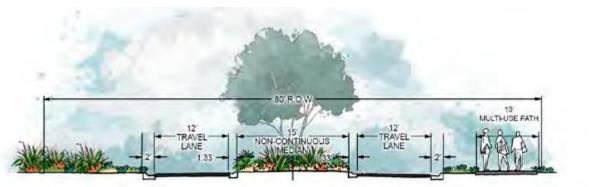




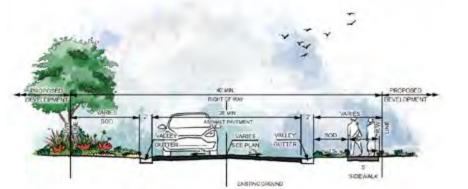


PAGE: 18 PATTERN & VISIONING PACKAGE






TYPICAL 80' ROADWAY SECTION



TYPICAL 40' NEIGHBORHOOD ROADWAY SECTION




RONDA HOMES PAGE: 20 PATTERN & VISIONING PACKAGE

PAGE: 21

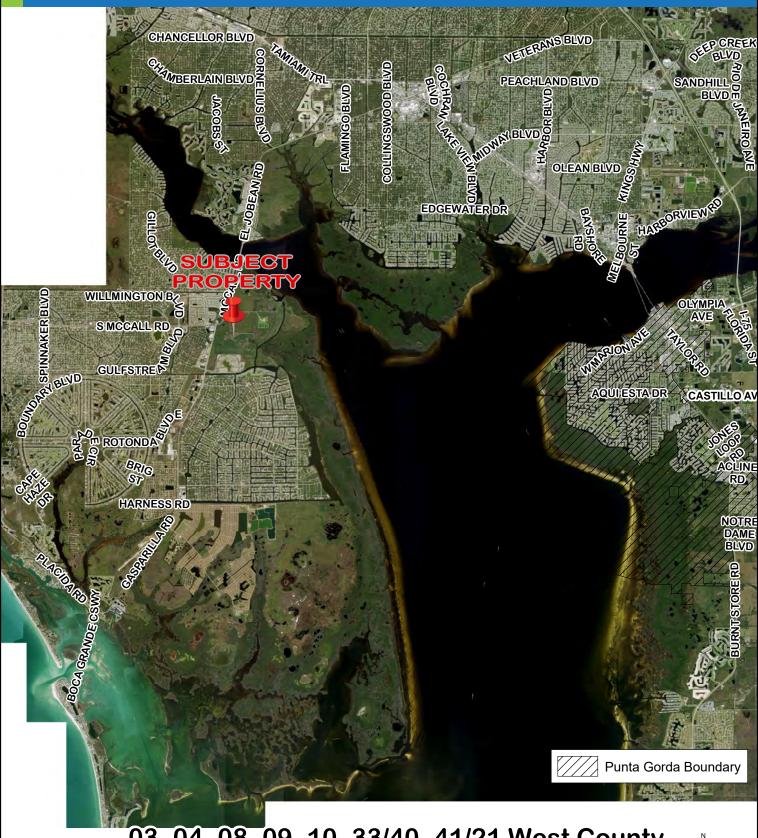
Conclusion

Harbor Village perfectly captures the essence of coastal living, blending West Indies architecture with modern design. Its extensive marina is a standout feature, providing direct access to the water and fostering a deep connection to nature. The inviting streets and vibrant public spaces are designed to complement the waterfront setting, offering a haven for water enthusiasts and nature lovers. Here, every element harmonizes to create an unparalleled, integrated lifestyle experience, where the allure of the marina and the natural surroundings set it apart from other communities in Southwest Florida.



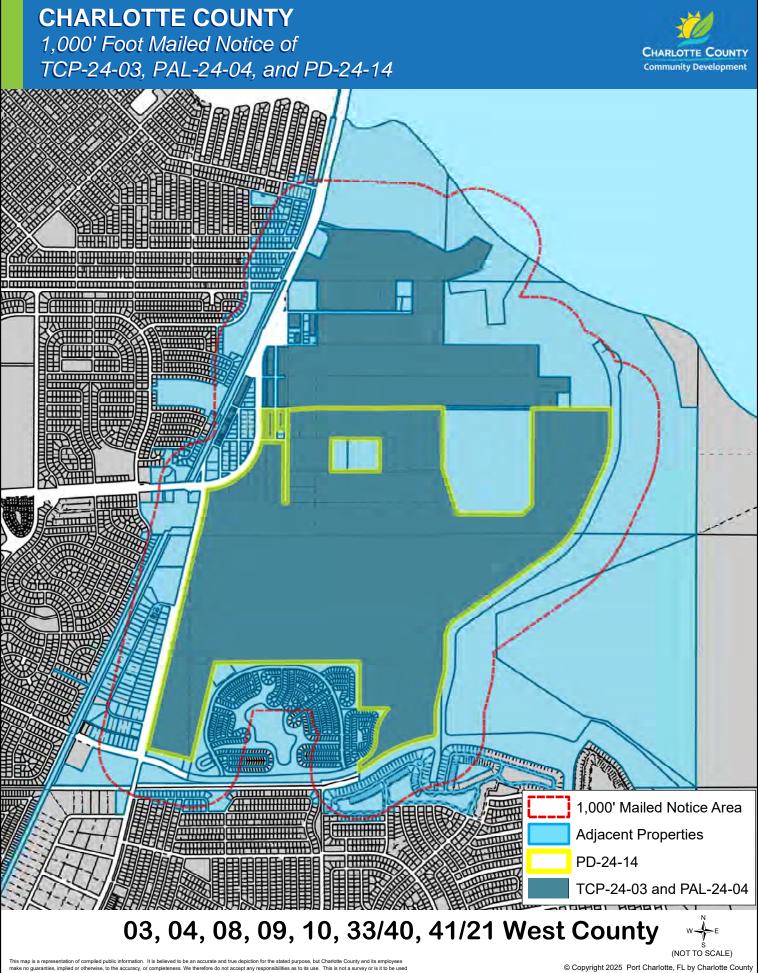






03, 04, 08, 09, 10, 33/40, 41/21 West County

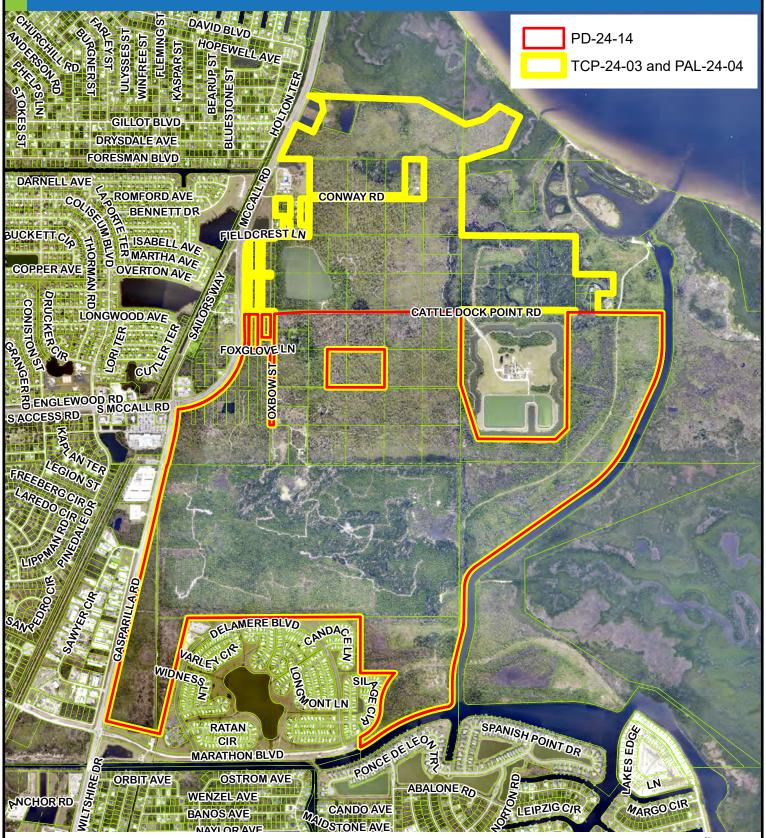




Date Saved: 2/1/2025 9:24:18 PM By: Shaoj-#SR-14080



Area Image for TCP-24-03, PAL-24-04, and PD-24-14



03, 04, 08, 09, 10, 33/40, 41/21 West County



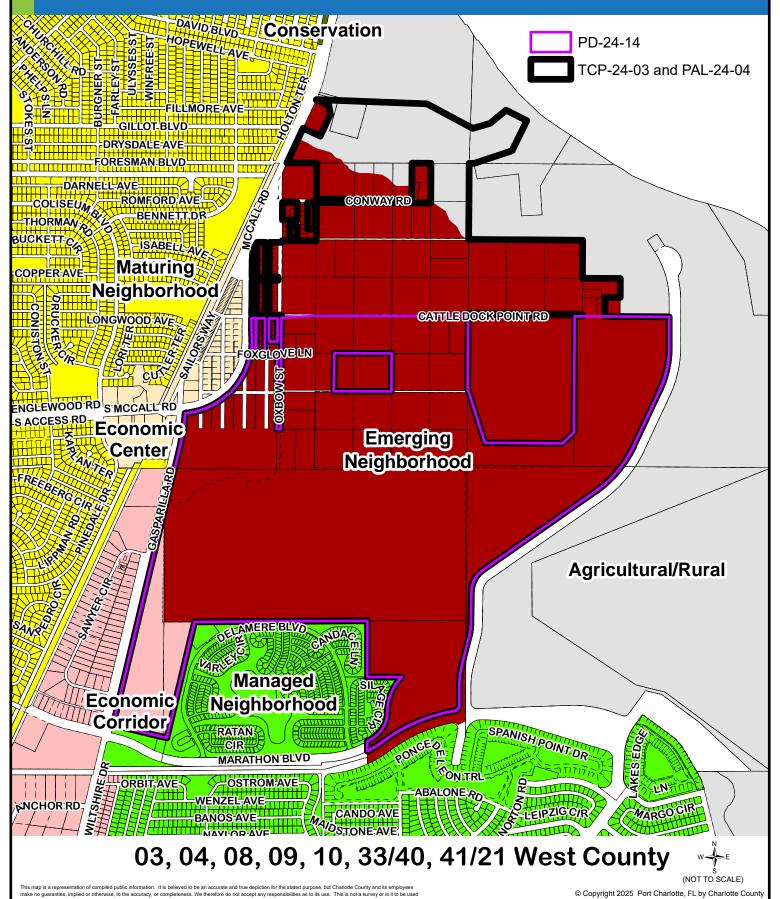




Date Saved: 2/1/2025 6:08:39 PM

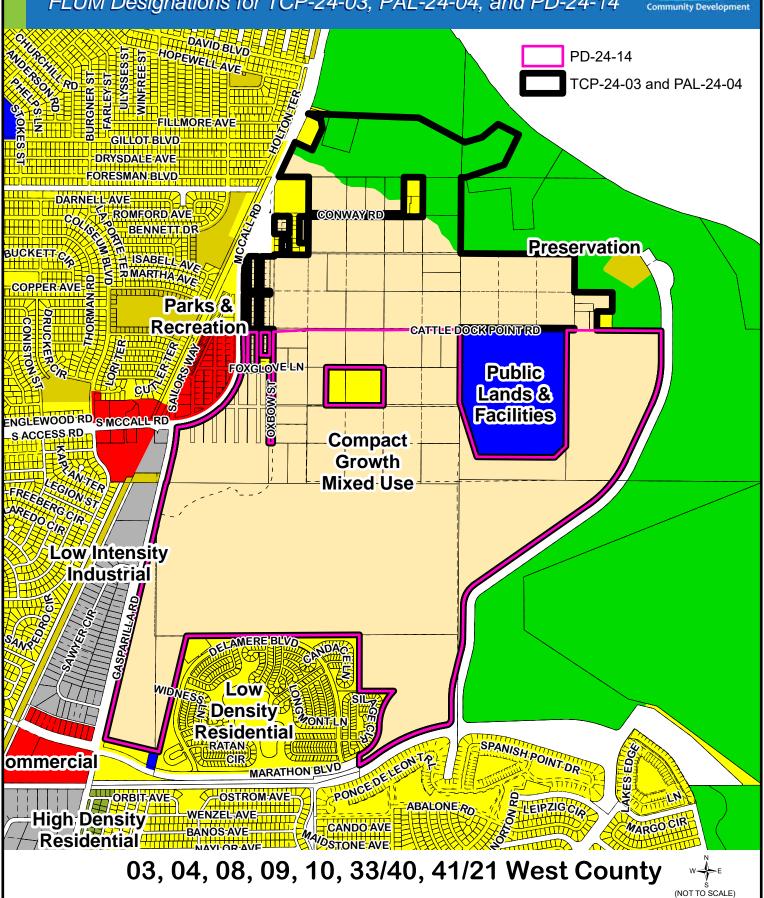
M:\Departments\LIS\Projects\Petition_Maps\Comp_Planning\2024\Plan Amendments\PAL-24-04 & PD-24-14\PCKTFramework_PAL-24-04_PD-24-14.mxd

By: Shaoj-#SR-14080



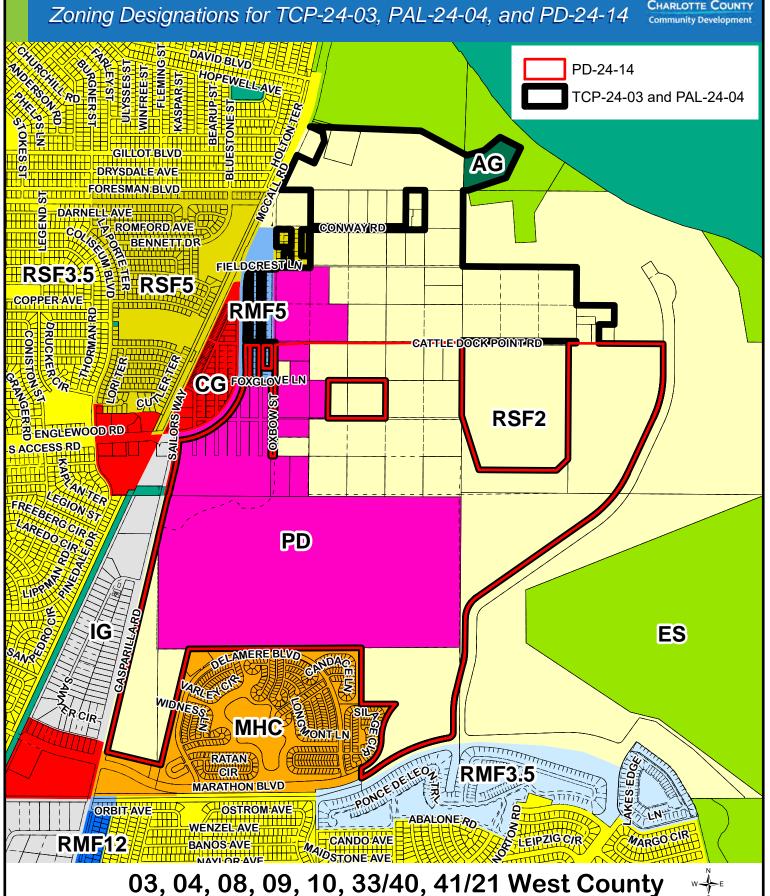


FLUM Designations for TCP-24-03, PAL-24-04, and PD-24-14



© Copyright 2025 Port Charlotte, FL by Charlotte County Date Saved: 2/1/2025 6:14:22 PM By: Shaoj-#SR-14080





© Copyright 2025 Port Charlotte, FL by Charlotte County Date Saved: 2/1/2025 10:03:30 PM By: Shaoj-#SR-14080