PD-22-00003 (Quasi-Judicial)

(Adoption Hearing BCC Land Use Meeting 03-28-2023)

Kolter Group Acquisitions, LLC



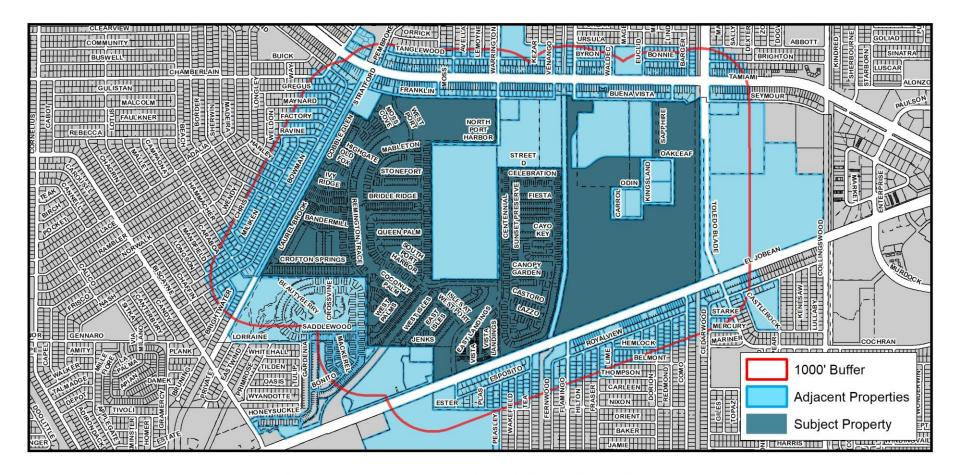
Proposed Changes

- A rezoning from PD (434.68± acres), RSF-3.5, RMF-10, OMI and CG to PD. This is a major modification to the existing PD, Ordinance Number 2021-024, in order to add an additional 196.14± acres located directly to the east of the existing development to have a mixture of residential and commercial development.
- Adopting a General PD Concept Plan.
- Properties located in Commission District IV.





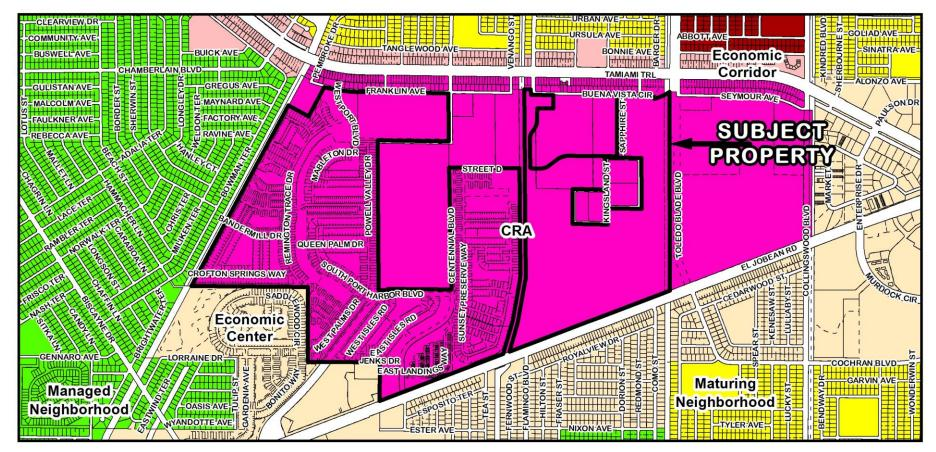
PD-22-00003 Location Map



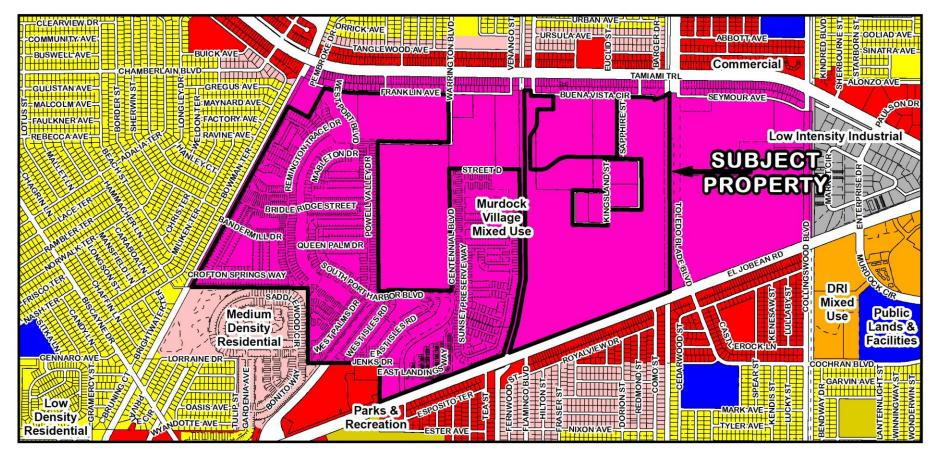
PD-22-00003 1000' Buffer Map



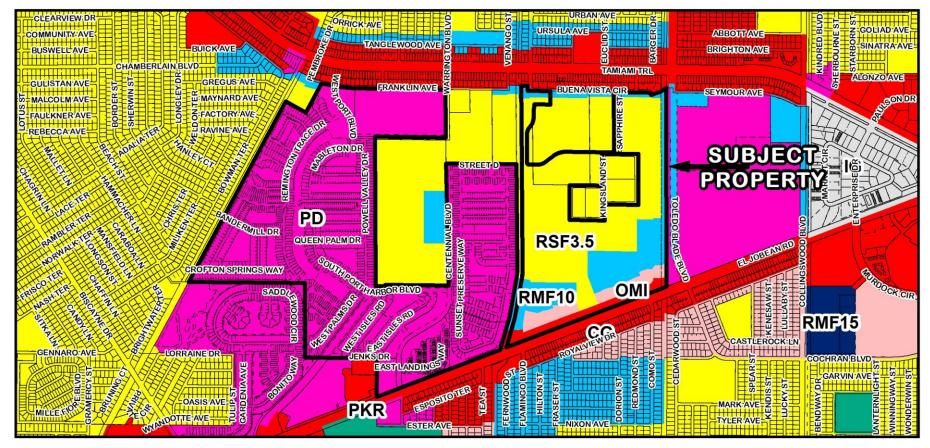
PD-22-00003 Area Image



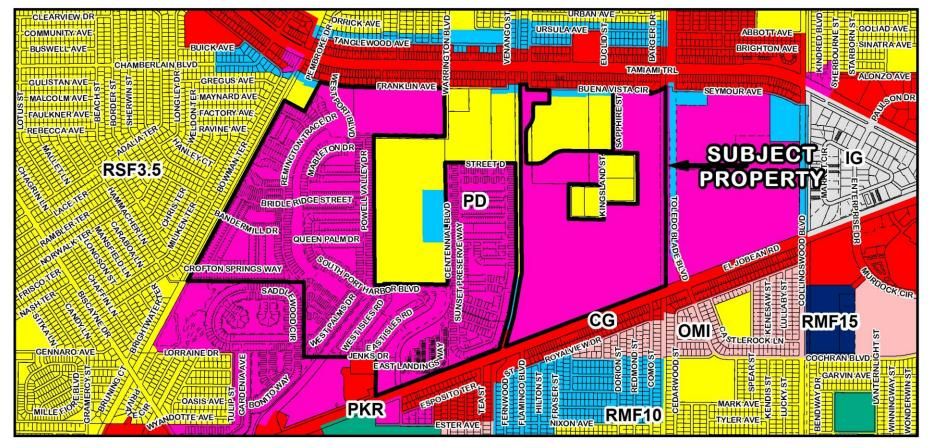
PD-22-00003 Framework



PD-22-00003 FLUM Designations



PD-22-00003 Existing Zoning Designations



PD-22-00003 Proposed Zoning Designations

