SV-23-11-07 (Legislative)

(Adoption Hearing BCC Land Use Meeting 03-24-2024)

Jeffrey M. Devine



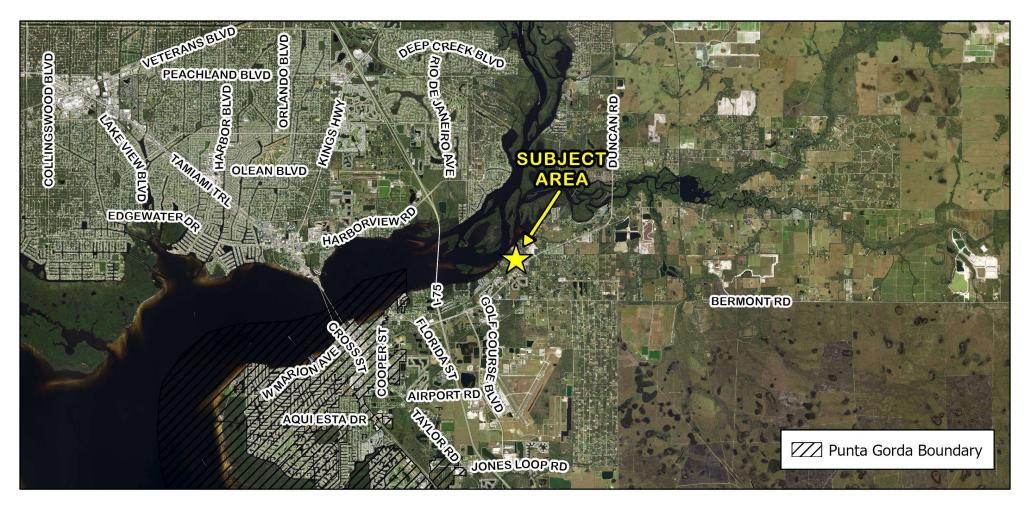
SV-23-11-07

- Jeffrey M. Devine is requesting to vacate the unnamed 15-foot alleyway lying between Lots A through G and the remainder of Lot 1, Block 29, Holyman's Subdivision, as recorded in Plat Book 1, Page 22, of the Public Records of Charlotte County, Florida. The total area to be vacated is 3,123± square feet and is generally located north and parallel to Cleveland Avenue (Ave), north and perpendicular to Beechwood Street, south of Riverside Drive and parallel to Griffith Ave, and within the Punta Gorda.
- Located in Commission District II





SV-23-11-07 Location Map



SV-23-11-07 2023 Aerial Location Map (Full Range)



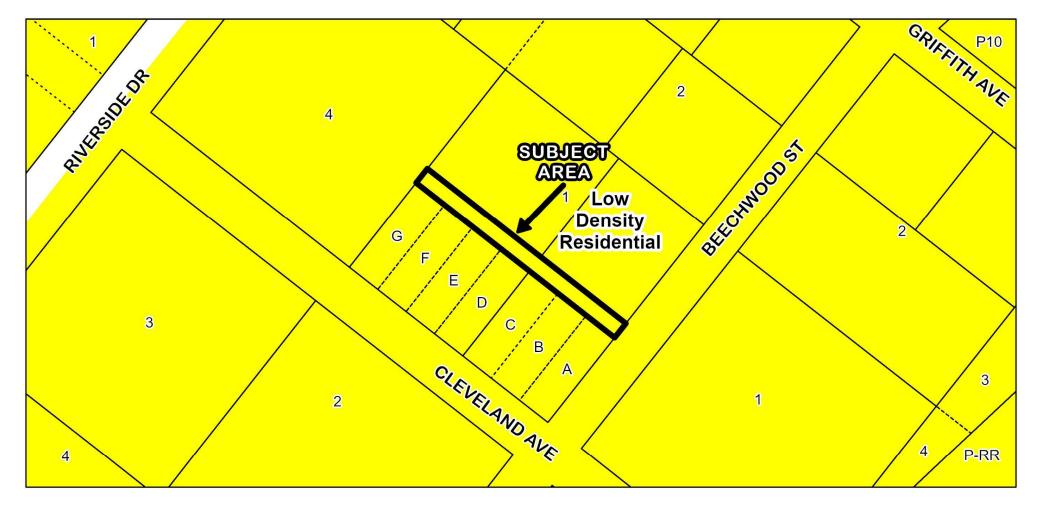
SV-23-11-07 2023 Aerial Location Map (Mid-Range)



SV-23-11-07 Aerial Location Map

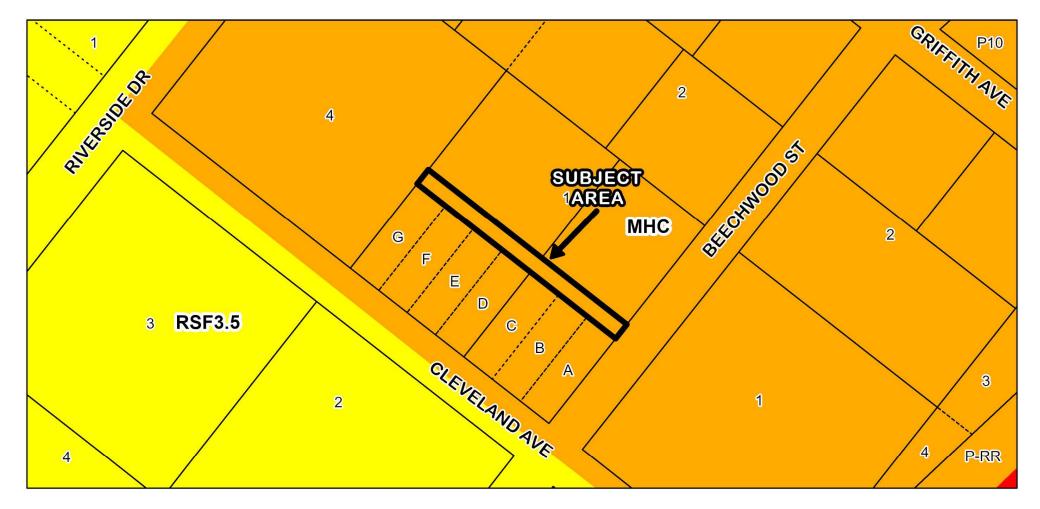


SV-23-11-07 2022 Google Earth Image

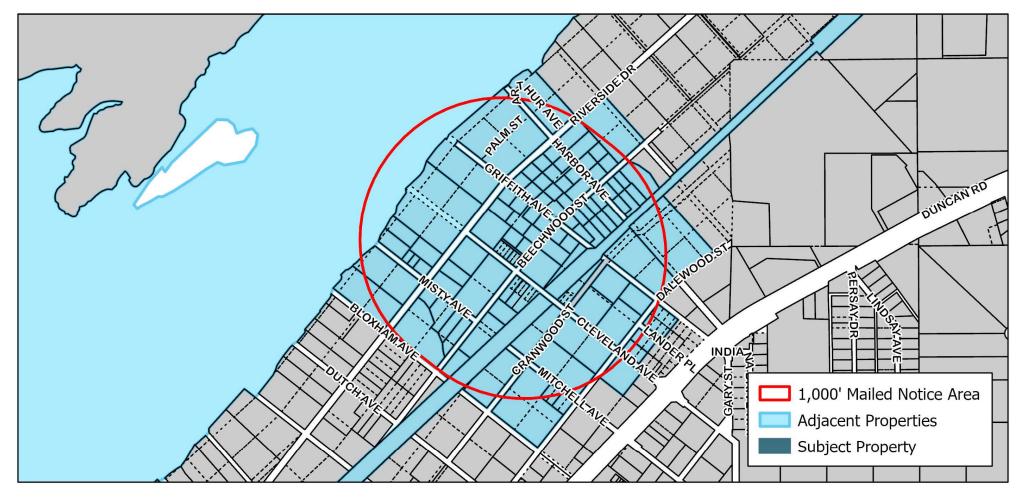


SV-23-11-07 FLUM Designations

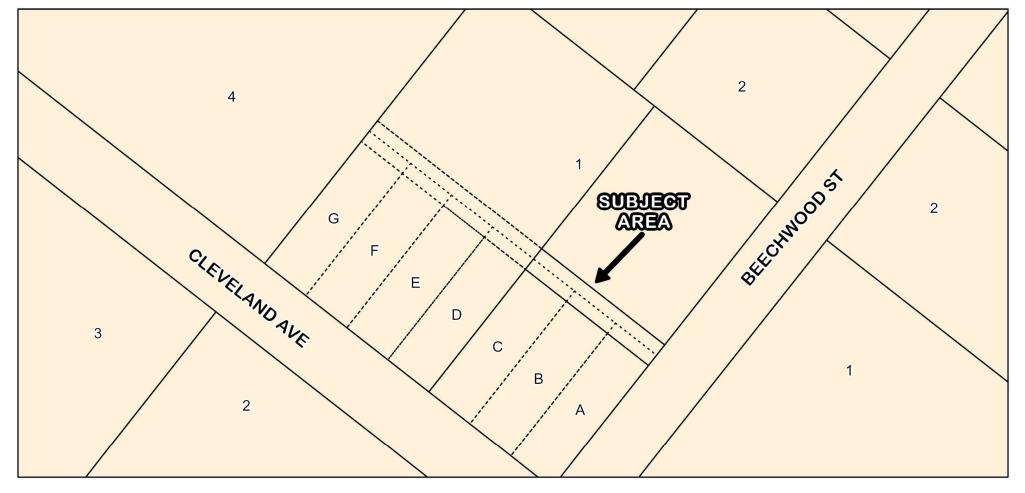
8



SV-23-11-07 Zoning Designations

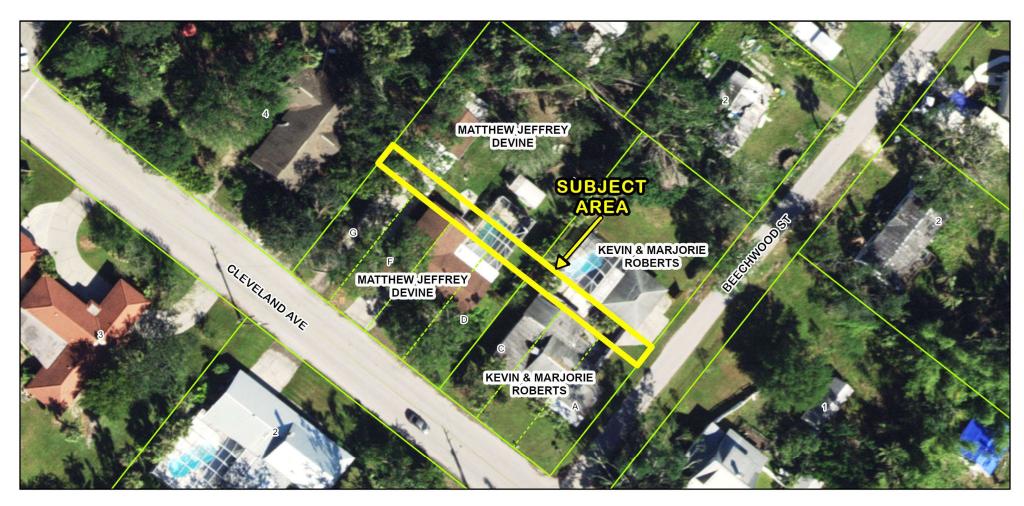


SV-23-11-07 1,000' Mailed Notice Area Map



SV-23-11-07 Proposed Changes

11



SV-23-11-07 Property Ownership



SV-23-11-07 Proposed Changes (Aerial)